


MINING TENEMENT REGISTER SEARCH MINING LEASE 37/1309

This Register Search issued pursuant to Section 103F(4) of the Mining 78 at: 11:1 D24



Resource Tenure Department of Energy, Mines, Industry Regulation and Safety



Rent Status

Due for Year End 30/01/2025: PAID IN FULL

Previous Amount Outstanding: \$0.00

Current Due: \$0.00

Rent for Year End 30/01/2026 :

Expenditure Status

Expended Year End 30/01/2024: NO EXPENDITURE REQUIRED

Current Year (30/01/2025) Commitment :

OWNERSHIP DETAILS

Current Holders

Name and Address

EMERALD RESOURCES (WA) PTY LTD

C/- M & M WALTER CONSULTING, PO BOX 8197, SUBIACO EAST, WA,

6008, admin@mmwc.com.au, 08 9381 5866

Total Shares: 100

Holder Changes

Dealing Status Date From (Shares) To (Shares)

Created 09/10/2024 11:15:54 Requested By: Brett Dunnachie/Page 1 of 8

A to A (Name) 710933 Recorded 30/07/2024 BULLSEYE MINING LIMITED (100) EMERALD RESOURCES (WA) PTY LTD (100)

Applicants on Receival

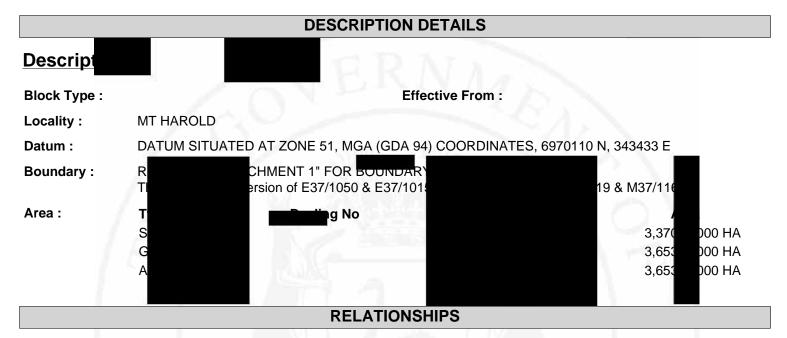
Name and Address **Shares BULLSEYE MINING LIMITED** 100

C/- M & M WALTER CONSULTING, PO BOX 8197, SUBIACO EAST, WA,

14:33:37

6008

Total Shares: 100



Relationships

Relationship **Dealing No Dealing Status** Tenement ID **Tenement Status**

Section 67 Recorded E 37/1015-I Conversion 489056 Dead Section 67 Conversion 489059 Recorded E 37/1050-I Dead

State Agreement Conversions

Applicable Legislation Effective Start Effective End

SURVEY DETAILS Survey **Surveyed Area** Surveyed Surveyor's Name Field Book Instruction **Project** Date **Date** HEYHOE, PD 10/04 3,370.50000 HA 04/05/2017 367 13369

Diagram 66745

Created 09/10/2024 11:15:54 Requested By: Brett Dunnachie/Page 2 of 8

Standard Plan

3,370.50000 HA

121° 26' 29" E

GENERAL DETAILS

General

Objection Closing Date: 25/07/2016

File Reference:

Receipt Number: 06-154597

Application Fee: \$462.80

20/06/2016

Survey Fee:


5040

Special Indicator

LEONORA SHIRE

Special Indicator Start End

SHIRE DETAILS **Shire** Shire Shire No Start End Area



Grantee Party Sec 31 Letter Sent:

Proposed Area to Grant: 3,364.84 HA

Centroid Latitude: 27° 22' 29" S

> Locality: 95km NE'ly of Leinster

Purposes:

Claims

Aboriginal Representative Area Bodies

Code Region Representative Body

Goldfields Native Title Services Goldfields 13

GRANT DETAILS

Recommendation

Recommended for: Grant 24/01/2017

Grant

Granted: 31/01/2017 Holder Notified: 31/01/2017 Licence/Lease

issued:

Centroid Longitude:

Term

Term: 21 Years From: 31/01/2017 To: 30/01/2038

ENDORSEMENTS/CONDITIONS DETAILS

Endorsements and Conditions

MINING TENEMENT REGISTER SEARCH MINING LEASE 37/1309 - Live **ENDORSEMENTS** Start Date End Date 1 The Lessee's attention is drawn to the provisions of the Aboriginal Heritage Act 1972 and any 31/01/2017 Regulations thereunder. The Lessee's attention is drawn to the Environmental Protection Act 1986 and the 31/01/2017 Environmental Protection (Clearing of Native Vegetation) Regulations 2004, which provides for the protection of all native vegetation from damage unless prior permission is obtained. In respect to Water Resource Management Areas (WRMA) the following endorsements 31/01/2017 apply: 3 The Lessee attention is drawn to the provisions of the: 31/01/2017 Waterways Conservation Act, 1976 Rights in Water and Irrigation Act, 1914 Metropolitan Water Supply, Sewerage and Drainage Act, 1909 Country Areas Water Supply Act, 1947 Water Agencies (Powers) Act 1984 gress to and d to cross over and through, the mining tenement 31/01/2017 The ri sonable time fficers of Department of Water (DoW) for inspection and investigation purposes. The storage and disposal of petroleum hydrocarbons, chemicals and potentially hazardous 31/01/2017 substances being in accordance with the current published version of the DoWs relevant Water Quality Protection Notes and Guidelines for mining and mineral processing. The taking of d an artesian well and the cons ning 31/01/20 or altering of a prohibited unless current lice been issued by Advice shall be sought from the DoW if proposing any mining/activity in respect to mining 31/01/2017 operations within a defined waterway and within a lateral distance of: • 50 metres from the outer-most water dependent vegetation of any perennial waterway, and 30 metres from the outer-most water dependent vegetation of any seasonal Measures such as drainage controls and stormwater retention facilities are to be implemented 31/01/2017 to minimise erosion and sedimentation of adjacent areas, receiving catchments and waterways. All activities to be undertaken so as to avoid or minimise damage, disturbance or 31/01/2017 contamination of waterways, including their beds and banks, and riparian and other water dependent vegetation. In respect to Proclaimed Ground Water Areas the following endorsement applies: 31/01/2017 The taking of groundwater and the construction or altering of any well is prohibited without 31/01/2017 10 current licences for these activities issued by DoW, unless an exemption otherwise applies. CONDITIONS Start Date End Date All waste materials, rubbish, plastic sample bags, abandoned equipment and temporary 31/01/2017 buildings being removed from the mining tenement prior to or at the termination of exploration 2 Unless the written approval of the Environmental Officer, DMP is first obtained, the use of 31/01/2017 drilling rigs, scrapers, graders, bulldozers, backhoes or other mechanised equipment for surface disturbance or the excavation of costeans is prohibited. Following approval, all topsoil being removed ahead of mining operations and separately stockpiled for replacement after

backfilling and/or completion of operations.

The Lessee notifying the holder of any underlying pastoral or grazing lease by telephone 3 or in person, or by registered post if contact cannot be made, prior to undertaking airborne geophysical surveys or any ground disturbing activities utilising equipment such as scrapers, graders, bulldozers, backhoes, drilling rigs; water carting equipment or other mechanised equipment.

31/01/2017

The Lessee or transferee, as the case may be, shall within thirty (30) days of receiving written 31/01/2017 notification of:-

- · the grant of the Lease; or
- registration of a transfer introducing a new Lessee;

advise, by registered post, the holder of any underlying pastoral or grazing lease details of the grant or transfer.

5 Mining on any road, road verge or road reserve being confined to below a depth of 15 metres 31/01/2017 from the natural surface.

MINING TENEMENT REGISTER SEARCH MINING LEASE 37/1309 - Live CONDITIONS Start Date End Date 6 The rights of ingress to and egress from Miscellaneous Licence 37/144 and 37/145 being at all 31/01/2017 times preserved to the licensee and no interference with the purpose or installations connected to the licence. The construction and operation of the project and measures to protect the environment to be 24/02/2017 carried out in accordance with the document titled: (MP Reg ID 59888) "North Laverton Gold Project Mining Proposal (Version 1)" dated 20 June 2016 signed by Dariena Mullan and retained on Department of Mines and Petroleum File No. EARS-MPMLA-59888 as Doc ID 4336517; (MCP Reg ID 59888) "North Laverton Gold Project Mine Closure Plan (Version 1)" dated 20 June 2016 signed by Dariena Mullan and retained on Department of Mines and Petroleum File No. EARS-MPMLA-59888 as Doc ID 4336517 Wher nce exists b e document(s) and the following conditions, then the fo nditions sha The development and operation of the project being carried out in such a manner so as to 24/02/2017 create the minimum practicable disturbance to the existing vegetation and natural landform. All topsoil and vegetation being removed ahead of all mining operations and being stockpiled 24/02/2017 appropriately for later respreading or immediately respread as rehabilitation progresses. 10 All rubbish and scrap is to be progressively disposed of in a suitable manner. 24/02/2017 The lessee taking all reasonable measures to prevent or minimise the generation of dust from 24/02/2017 11 all materials ha s, stockpiles, open areas and t Where saline water is used for dust suppression, all reasonable measures being taken to avoid 24/02/2017 12 any detrimental effects to surrounding vegetation and topsoil stockpiles. Placement of v ist because at the final footpr 13 be 24/02/20 impacted upon dence or be within the zone of On the completion of operations or progressively when possible, all waste dumps, tailings 14 24/02/2017 storage facilities, stockpiles or other mining related landforms must be rehabilitated to form safe, stable, non-polluting structures which are integrated with the surrounding landscape and support self sustaining, functional ecosystems comprising suitable, local provenance species or alternative agreed outcome to the satisfaction of the Executive Director, Environment Division, DMP. 15 The Lessee submitting to the Executive Director, Environment Division, DMP, a brief annual 24/02/2017 report outlining the project operations, minesite environmental management and rehabilitation work undertaken in the previous 12 months and the proposed operations, environmental management plans and rehabilitation programs for the next 12 months. This report is to be submitted each year in: February A Mine Closure Plan is to be submitted in the Annual Environmental Reporting month specified 10/10/2023 16 in tenement conditions in the year specified below, unless otherwise directed by the Executive Director Resource and Environmental Compliance Division, Department of Mines, Industry Regulation and Safety. The Mine Closure Plan is to be prepared in accordance with the Department's "Guidelines for Preparing Mine Closure Plans": 2026 A Mine Closure Plan is to be submitted in the Annual Environmental Reporting month 24/02/2017 09/10/2023 specified in tenement conditions in the year specified below, unless otherwise directed by an Environmental Officer, DMP. The Mine Closure Plan is to be prepared in accordance with the "Guidelines for Preparing Mine Closure Plans" available on DMP's website: 2018 All Exploration and prospecting disturbances, excluding supporting infrastructure, being 25/09/2024 backfilled and rehabilitated to the satisfaction of the Environmental Officer, Department of Energy, Mines, Industry Regulation and Safety. Backfilling and rehabilitation being required no later than 12 months after completion of the activity unless otherwise approved in writing by the Environmental Officer, Department of Energy, Mines, Industry Regulation and Safety. 18 All supporting infrastructure for exploration and prospecting including core yards, laydowns, 25/09/2024 camps, and access tracks (excluding drill lines), being rehabilitated to the satisfaction of the Environmental Officer, Department of Energy, Mines, Industry Regulation and Safety. Rehabilitation being required by the earlier of 12 months from the infrastructure being no longer required to support exploration, or 12 months from the relevant programme of work expiring, unless otherwise approved in writing by the Environmental Officer, Department of

Created 09/10/2024 11:15:54 Requested By: Brett Dunnachie/Page 5 of 8

25/09/2024

The tenement holder must maintain appropriate records of exploration/prospecting activities.

and associated rehabilitation undertaken, in order to demonstrate compliance with all

Energy, Mines, Industry Regulation and Safety.

19

CONDITIONS Start Date End Date

conditions and environmental management and rehabilitation practice commitments. These records to be made available to the Department upon request.

All exploration and prospecting operations to comply with the environmental management and 25/09/2024 rehabilitation practice commitments provided in the approved programme of work.

DEALINGS DETAILS

Dealings

Objection 491012

Encumbrances

Application to Amend 489170 Lodged: 09:09:17 21 June 2016
Amending: Other/Non-title changes

Form 21 Amended to reflect holder shares for Bullseye Mining Ltd as

100 shares.

RECORDED: 09:09:17 21 June 2016 Lodged: 12:17:51 21 July 2016

Objectors: DARLOT MINING COMPANY PTY LTD

Objection Type: Tenement Application

RECORDED: 12:17:51 21 July 2016 WITHDRAWN: 00:00 24 January 2017

Wardens Decision 00:00 24 January 2017

Made on:

Wardens Decision Finalised

Status:

Wardens Decision In Chambers by a Minute of Programming

Text: Directions sought by Consent Obj 491012

Withdrawn, no order as to costs. Warden S De

Maio

Extension of Time 526829 Lodged: 14:26:03 29 March 2018

Type: Form 5

RECORDED: 14:26:03 29 March 2018 APPROVED: 10:14:37 04 April 2018

Time to lodge form 5 for Year ending 30 January 2018 - extended up

until close of business 06 April 2018

Application for Forfeiture 560287 Lodged: 08:30 12 August 2019

Applicant: WOLSKI, Zygmund

Respondent: BULLSEYE MINING LIMITED

RECORDED: 08:30 12 August 2019

Warden's Dismissed 04/07/2024 10:00:00

Determination:

1. The following applications for forfeiture be dismissed with no orders as to costs: 560291, 560293, 560294, 560295, 560296, 560300, 560279, 560283, 560274, 560284, 560285, 560287, 560286, 579129, 579130, 579132, 579135, 579133, 579125.2. Upon the making of Order 1, the Interlocutory Application 697040 be dismissed with no orders as to costs.3. The mention date of 26 July 2024 be vacated, and parties be excused from any further attendance.

Warden: McPhee

Application for Forfeiture 571403 Lodged: 16:00 03 February 2020

Applicant: GOLDEN SOAK ENTERPRISES PTY LTD

Respondent: BULLSEYE MINING LIMITED RECORDED: 16:00 03 February 2020 WITHDRAWN: 15:30:04 11 August 2023

Lodged: 12:07:49 31 March 2022

Type: Form 5

RECORDED: 12:07:49 31 March 2022

Application to Amend 675499 Lodged: 08:30 10 May 2023

Amending: Address (Including DTC Details)

Created 09/10/2024 11:15:54

Extension of Time 646139

From: Principal Place of Business : BULLSEYE MINING

> LIMITED, C/- M & M WALTER CONSULTING, PO BOX 8197, SUBIACO EAST, WA, 6008 and DTC: BULLSEYE MINING LIMITED, C/- M & M WALTER CONSULTING, PO BOX 8197,

SUBIACO EAST, WA, 6008

To: Principal Place of Business: BULLSEYE

> MINING LIMITED, C/- M & M WALTER CONSULTING, PO BOX 8197, SUBIACO EAST, WA, 6008, admin@mmwc.com.au, 08 9381 5866 and DTC :BULLSEYE MINING LIMITED, C/- M & M WALTER CONSULTING, PO BOX 8197, SUBIACO EAST, WA, 6008,

admin@mmwc.com.au, 08 938

08:30 10 May 2023

Interlocutory Application 697040

Application to Amend 710933

Lodged: 10:24:52 21 February 2024 Applicant: **BULLSEYE MINING LIMITED**

Respondent: WOLSKI, Zygmund

RECORDED:

Affecting: Application for Forfeiture 560287 M 37/1309

RECORDED: 10:24:52 21 February 2024

Outcome: Dismissed 04/07/2024 10:00:00

1. The following applications for forfeiture be dismissed with no orders as to costs: 560291, 560293, 560294, 560295, 560296, 560300, 560279, 560283, 560274, 560284, 560285, 560287, 560286, 579129, 579130, 579132, 579135, 579133, 579125.2. Upon the making of Order 1, the Interlocutory Application 697040 be dismissed with no orders as to costs.3. The mention date of 26 July 2024 be vacated, and parties be excused from any further attendance.

Warden: **McPhee**

Lodged: 14:33:37 30 July 2024

From: **BULLSEYE MINING LIMITED**

Amending: Name

To: EMERALD RESOURCES (WA) PTY LTD

RECORDED: 14:33:37 30 July 2024

BOND DETAILS

Bond date Bond status Bond status date Bond Surety Amount

RENT DETAILS

Rent Payments

Type	Year	Receipt Date	Payment No	Receipt No	MR Lodged	Amount	Rental Area	Effective Date	Amount Due	Discrepancy
Payment	2025	29/01/2024	3545015780	10496362	OL	3	3,370.50000 HA	04/05/2017		\$0.00
Payment	2024	30/01/2023	5368377734	10322482	OL					
Payment	2023	24/01/2022	4574905172	10239986	OL	3	3,370.50000 HA	04/05/2017		\$0.00
Payment	2022	20/01/2021	2911923296	10179081	OL	3	3,370.50000 HA	04/05/2017		\$0.00
Payment	2021	31/01/2020	5200679404	10131557	OL	3	3,370.50000 HA	04/05/2017		\$0.00
Payment	2020	29/01/2019	3896643958	10083866	OL	3	3,370.50000 HA	04/05/2017		\$0.00
Payment	2019	14/12/2017	4089798146	(REFUND)	OL	3	3,370.50000 HA	04/05/2017		\$0.00
Declined				FIL-1766						
Payment	2019	14/12/2017	4089798146	8450123271	OL					
Refund	2018	28/05/2018		(REFUND)	PE	3	3,370.50000 HA	04/05/2017		\$0.00
				06-154597						
Payment	2018	20/06/2016		06-154597	PE					

EXPENDITURE/EXEMPTION DETAILS

Expenditure/Exemptions

Year	Minimum Expenditure	Expenditure Lodged	Total Expenditure	Exemption Amount	Exemption Lodged	Exemption Number	Exemption Status	
2025		_						
2024	\$0.00	18/03/2024						
2023	\$0.00	29/03/2023						
2022	\$0.00	20/04/2022						
2021	\$0.00	31/03/2021						
2020		30/03/2020			30/03/2020	575209	Granted	25/05/2020
2019		29/03/2019						
2018		29/03/2019						
		05/04/2018						

Expenditure Details

Year	Lodged	Exploration Activities	Mining Activities	Aboriginal Survey	Rent/Rates	Admin.	Prospecting	Total Expenditure
2024	18/03/2024		\$0.00		3		\$0.00	
2023	29/03/2023		\$0.00	\$0.00			\$0.00	
2022	20/04/2022		\$0.00	\$0.00			\$0.00	
2021	31/03/2021			\$0.00			\$0.00	
2020	30/03/2020		\$0.00	\$0.00			\$0.00	
2019	29/03/2019		\$0.00	\$0.00			\$0.00	
2018	29/03/2019		\$0.00	\$0.00			\$0.00	
2018	05/04/2018		\$0.00	\$0.00			\$0.00	

COMBINED REPORTING DETAILS

C Number: 65/1995 Reporting Date: 31/03

Project: Dingo Range Central - Melrose Affecting 01/01 - 31/12

Period:

Active Tenements:

E 37/1017-I (25/05/2011) E 37/1018 (31/05/2023) E 37/1051-I (25/05/2011) E 37/1052-I (25/05/2011) E 37/1208 (1 E 37/1229 (14/12/2016) E 37/1243-I (31/05/2023) E 37/1262 (14/12/2016) E 37/1263 (14/12/2016) E 37/1290-I (04/08/2023) E 37/1264 (14/12/2016) E 37/1265 (14/12/2016) E 53/1380-I (31/05/2023) M 37/108 (30/03/1995) M 37/519 (16/06/1997) M 37/1167 (14/11/2006) M 37/1309 (31/05/2023)

End of Search

Created 09/10/2024 11:15:54

Requested By: Brett Dunnachie/Page 8 of 8