

Main Roads Western Australia

Report for North West Coastal Highway SLK 145.6 Targeted Flora and Fauna Survey

February 2012





This Main Roads Western Australia, North West Coastal Highway SLK 145.6 Targeted Flora and Fauna Survey ("Report"):

- has been prepared by GHD Pty Ltd ("GHD") for Main Roads Western Australia;
- may only be used and relied on by Main Roads Western Australia (MRWA);
- must not be copied to, used by, or relied on by any person other than MRWA without the prior written consent of GHD;
- may only be used for the purpose of Targeted Flora and Fauna Survey (and must not be used for any other purpose).

GHD and its servants, employees and officers otherwise expressly disclaim responsibility to any person other than MRWA arising from or in connection with this Report.

To the maximum extent permitted by law, all implied warranties and conditions in relation to the services provided by GHD and the Report are excluded unless they are expressly stated to apply in this Report.

The services undertaken by GHD in connection with preparing this Report:

- were limited to those specifically detailed in Section 1.2 of this Report;
- did not include trapping

The opinions, conclusions and any recommendations in this Report are based on assumptions made by GHD when undertaking services and preparing the Report ("Assumptions"), including (but not limited to):

 All available information has been provided to GHD by Main Roads Western Australia (MRWA).

GHD expressly disclaims responsibility for any error in, or omission from, this Report arising from or in connection with any of the Assumptions being incorrect.

Subject to the paragraphs in this section of the Report, the opinions, conclusions and any recommendations in this Report are based on conditions encountered and information reviewed at the time of preparation and may be relied on until 2015, after which time GHD expressly disclaims responsibility for any error in, or omission from, this Report arising from or in connection with those opinions, conclusions and any recommendations.



Contents

Exe	ecutive Summary	i
1.	Introduction	1
	1.1 Background	1
	1.2 Scope of Works	1
2.	Methodology	2
	2.1 Desktop Assessment	2
3.	Desktop Assessment	4
	3.1 Project Area	4
	3.2 Land Use	4
	3.3 Results of Previous Surveys	4
	3.4 2011 Desktop Threatened Fauna Assessment	8
4.	2011 Field Assessment	10
	4.1 Results of Flora Investigation	10
	4.2 Fauna Investigation	13
5.	Clearing of Native Vegetation	17
	5.1 Vegetation Clearing	17
6.	Requirement for Referral or Other Clearances	19
7.	Conclusion and Recommendations	20
	7.1 Conclusion	20
	7.2 Recommendations	21
8.	Limitations	22
	8.1 Survey Limitations	22
	8.2 Report Limitations	22
9.	References	23
Tal	able Index	
-	Table 1 Vegetation Extent and Status	4



Table 2	Specific Flora Species Survey Recorded by GHD (2009)	6
Table 3	Nature Map Assessment of Threatened Fauna	8
Table 4	Factors Likely to Influence the Survey Design from EPA (2004b)	13
Table 5	Threatened Targeted Survey Focus	14
Table 6	Eurardy Station North West Coastal Highway 145.6 Location of Conservation Significant Flora	27
Table 7	NWCH SLK 145.6 Survey Areas Fauna Records	53

Figure Index

Figure 1	North West Coastal Highway SLK 145.6 Project Location
Figure 2	North West Coastal Highway SLK 145.6 Project Area
Figure 3	North West Coastal Highway SLK 145.6 Vegetation Type/Extent
Figure 4	North West Coastal Highway SLK 145.6 Vegetation Condition
Figure 5	Thryptomene sp. Wandana preferred habitat and recorded locations
Figure 6	Philotheca kalbarriensis preferred habitat and recorded locations
Figure 7	Wurmbea murchisoniana preferred habitat and recorded locations
Figure 8	Location of Priority Species

Appendices

- A Figures
- B Flora
- C Fauna
- D Assessment Against the Ten Clearing Principles



Executive Summary

Main Roads Western Australia (Main Roads) has identified a potential material site within Eurardy Station, located along North West Coastal Highway approximately 30 km north of the Murchison River. The proposed material site has been vested to Main Roads through Section 19 approvals for material extraction, in accordance with the *Mining Act 1978*.

A biological survey was previously conducted over the proposed material site and surrounds in 2009, with three Priority Flora species recorded within the vicinity of the material site. A targeted flora survey was required focusing on the populations of *Thryptomene* sp. Wandana (Priority 3) [previously known as *Thryptomene ninghanensis* (Priority 1)], *Philotheca kalbarriensis* (Priority 2) and *Wurmbea murchisoniana* (Priority 4) identified in 2009.

No threatened fauna species were recorded during the biological survey in 2009. However, Main Roads requested a targeted fauna survey focusing on the Malleefowl, Trapdoor Spider and Western Spiny-Tailed Skink to be undertaken at the proposed material site and surrounds.

The targeted flora assessment was undertaken at the start of October 2011. The survey was conducted during the period of the year when the *Thryptomene* sp. Wandana, *Philotheca kalbarriensisi* and *Wurmbea murchisoniana* were flowering.

- A total of 45 Philotheca kalbarriensis was recorded within the Project Area and surrounds;
- A total of 6,553 *Thryptomene* sp. Wandana was recorded within the Project Area and surrounds, with 4,450 potentially directly impacted by proposed clearing;
- No Wurmbea murchisoniana were recorded during this survey, with GHD (2009) recording this species outside the Project Area; and
- The proposed works are considered unlikely to be at variance with Condition (a) of the Ten Clearing Principles. The proposed works will only impact on approximately 4.38% of the total known population that occurs within the preferred habitat within the vicinity of the Project Area.

The targeted fauna assessment was conducted in conjunction with the flora survey at the start of October 2011.

Malleefowl

The woodlands and shrublands are considered a suitable habitat for this species. However, no nest mounds were recorded within the vicinity of the Project Area during 2009 or 2011 field surveys. While this species has been recorded from Eurardy Station in the past, impact on this species from project works is considered to be minimal due to the already disturbed nature of the material pit area.

Western Spiny-tailed Skink

The northern extent of the Project Area comprises of suitable habitat type for the Western Spiny-tailed Skink. This section of the Project Area was characterised by open woodlands comprising of hollow logs and bark.

The Western Spiny-tailed Skink was not recorded in the 2009 and 2011 field surveys. There are no previous known records to suggest that they occur within the Project Area. GHD considers that the

i



probability of this species occurring within the Project Area is considered unlikely. The closest known record occurs near Bowgada and Perenjori on the Wubin Mullewa Road (>125 km away).

Potential habitat occurs within the Project Area for this species, however due to the relatively disturbed nature of the Project Area GHD considers that the probability of this species occurring within the Project Area is considered unlikely.

Shield-backed Trapdoor Spider

This species was not recorded in 2009 and 2011 field surveys; and the Project Area occurs to the north and east of known distribution records.



1. Introduction

1.1 Background

Main Roads Western Australia (Main Roads) has slowly been exhausting material stockpiles required for road construction and maintenance. Main Roads is currently in the process of developing a region-wide strategic plan to identify potential future material sites. The identification of material sites will help the Mid West region locate required road building material for road construction and maintenance as well as for use during emergency situations that may arise after events such as natural disasters and vehicle accidents.

As part of this region-wide strategic material plan, Main Roads has identified a potential material site within Eurardy Station, located along the North West Coastal Highway approximately 30 km north of the Murchison River (Figure 1). The proposed material site has been vested to Main Roads through Section 19 approvals for material extraction, in accordance with the *Mining Act 1978*.

A biological survey was previously conducted over the proposed material site and surrounds in 2009, with three Priority Flora species recorded within the vicinity of the material site. A targeted flora survey was required, focusing on the populations of *Thryptomene* sp. Wandana (Priority 3) [previously known as *Thryptomene ninghanensis* (Priority 1)], *Philotheca kalbarriensis* (Priority 2) and *Wurmbea murchisoniana* (Priority 4) identified in 2009. Main Roads has also requested a targeted fauna survey focusing on the Malleefowl, Trapdoor Spider and Western Spiny-Tailed Skink be conducted within the material site area.

1.2 Scope of Works

Main Roads requested GHD Pty Ltd to complete a targeted flora survey and a targeted fauna survey for the above project.

The purpose of this survey is to provide an appropriate examination and description of the receiving environment to ensure that conservation significant flora and fauna are identified and recorded.

1



Methodology

2.1 Desktop Assessment

A desktop assessment was undertaken prior to the field survey. This included an examination of previous reports and a literature search for information pertaining to project specific conservation significant flora and fauna species.

2.1.1 Field Assessment

The field survey was assessed against the desktop assessment undertaken for the existing environment within the Project Area. The field survey and subsequent report included the following actions and details:

Physical Environment

- A description and summary of climatic data and how it affected the outcomes of the proposed works; and
- Broad soil descriptions, including the presence of acid sulphate soils and their relationship to topography and plant communities.

Flora and Vegetation

- An inventory of the vascular plant species in the Project Area;
- A review of, and search for, native plant species considered to be rare or potentially endangered.
 Other species of interest, including those of limited distribution or outliers from their known range, were discussed. Locations of Threatened (Declared Rare) or Priority Flora were mapped at a suitable scale and GPS locations presented within an excel spreadsheet;
- An inventory of dominant exotic plants and that included declared noxious plants and environmental weed species;
- An assessment whether weeds were likely to spread to and potential environmental harm to adjacent areas of native vegetation in good or better condition;
- A description and location, included mapping, of plant communities. Communities linkages were made where possible, generally if they were already identified;
- A discussion of the presence, location, extent and impact of any plant pests or diseases. This included *Phytophthora* dieback, Tuart borer or canker;
- A review of the local and regional significance of the plant communities in terms of their intrinsic value, extent, rarity and condition; and
- Assessment undertaken with reference to the Environmental Projection Authority (EPA) Guidance Statement No. 51 (EPA, 2004a).

Fauna

- An inventory of the vertebrate fauna species in the Project Area;
- Targeted fauna survey of species noted in scope;
- A review of the fauna species considered to be rare or in need of special protection; and



• The fauna assessment was undertaken with reference to the EPA Guidance Statement No. 56 (EPA, 2004b).



3. Desktop Assessment

3.1 Project Area

The Project Area is located within Eurardy Station, located along the North West Coastal Highway east of SLK 145.6. Eurardy Station is also located approximately 30 km north of the Murchison River (Figure 1).

3.2 Land Use

The Project Area is situated within a previously disturbed area that has been used extensively for the purpose of material extraction for use in road construction and maintenance. The majority of these excavation works were undertaken during the 1970s, prior to the establishment of current statutory environmental regulations. The proposed material site includes an area not previously disturbed (except for exploration tracks) by historical material extraction activities.

3.3 Results of Previous Surveys

The Project Area has been previously surveyed for vegetation, flora and fauna in October 2009 (GHD, 2009). The results of the previous survey are below.

3.3.1 Vegetation Extent and Status

Native vegetation types represented in the Project Area; their extent and reservation status are drawn from the CAR Reserve Analysis 2009 (Government of Western Australia 2010). Extents at the State, IBRA, Sub-IBRA and the Local Government Area (LGA) (Shire of Northampton) level are shown in Table 1 This Vegetation Association is considered of *Least Concern*.

Table 1 Vegetation Extent and Status

Vegetation Association	Description	Pre-European extent (Ha)	Current Extent (Ha)	% Remaining	Status
365	Shrublands; bowgada and jam scrub with scattered York gum and red	State: 55,983.31 IBRA: 13,700.14	State: 52,131.83 IBRA: 11,673.66	State: 93.12 IBRA: 85.21 LGA: 97.45	State: Least Concern IBRA: Least Concern
	mallee	LGA: 12,878	LGA: 12,550.10		IBRA: Least Concern

3.3.2 Project Area Vegetation Description

A total of eight vegetation types were identified across the Project Area by GHD (2009). These vegetation types are identified in Figure 4 and include:

1. Tall shrubland of *Acacia coolgardiensis*, *A. neurophylla* and *A. rhodophloia* over open heath of *Thryptomene ninghanensis* with *Baeckea pentagonantha* and *Melaleuca cordata*.



- 2. Open woodland of *Eucalyptus loxophleba* over scattered *Acacia tetragonophylla* over mixed chenopods.
- 3. Tall shrubland of *Acacia sp. narrow phyllode*, *A. tetragonophylla* and *Hakea recurva* over mixed chenopods.
- 4. Open tree mallee of *Eucalyptus rigidula* and *E. eudesmioides* with scattered *Melaleuca atroviridis* over mixed shrubs.
- 5. Tall shrubland of *Acacia tetragonophylla* and *A. sp. narrow phyllode* adjacent to granite outcrop and herbfield.
- 6. Regrowth/Rehabilitation Areas.
- 7. Cleared/Degraded Vegetation.
- 8. Open shrubland of *Acacia tetragonophylla*, *A. sp. narrow phyllode* and *A. ramulosa var. ramulosa* over mixed chenopods.

3.3.3 Project Area Vegetation Condition

Vegetation condition throughout the Project Area ranged from Condition 1 - 2 (*Pristine or Nearly So-Excellent*) to Condition 6 (*Completely Degraded*). The main disturbance factor was historical clearing for the purpose of material extraction.

During the flora survey it was noted that areas of vegetation within the Project Area exhibited signs of fire and drought impact. The most obvious of which was observed in the dominate upper-storey *Acacia* species. These areas were mainly located in the eastern portion of the Project Area and have been given a Condition rating of *Very Good* (Condition 3).

3.3.4 Threatened Ecological Communities

All vegetation units identified during the time of survey are not considered to represent any Threatened or Priority Ecological Community. Therefore GHD does not consider vegetation units within the Project Area to represent any complex of particular conservation significance.

3.3.5 Threatened Flora Species

No Endangered or Vulnerable species pursuant to Section 178 of the Environment Protection and Biodiversity Conservation Act 1999 were recorded during the survey.

No plant taxa gazetted as Declared Rare [in 2009 – now Threatened (Declared Rare)] pursuant to subsection 2 of Section 23F of the *Wildlife Conservation Act 1950* (Atkins, 2008) were recorded from the Project Area.

Three Priority Flora species were located in the Project Area, being:

- Philotheca kalbarriensis (Priority 2);
- Thryptomene ninghanensis [now Thryptomene sp. Wandana (M.E. Trudgen 22016)] (Priority 3);
 and
- Wurmbea murchisoniana (Priority 4).



Table 2 Specific Flora Species Survey Recorded by GHD (2009)

Taxon	Conservation Code	Quantity Found	Location*	Comment	Record Inside (√) or Outside (X) Project Area
Thryptomene sp. Wandana	P3		275001 mE 6951000 mN	2% canopy cover in Quadrat 2.	X
Thryptomene sp. Wandana	P3	47	275163 mE 6950973 mN	In a 100m transect, 47 alive (191 dead) were recorded.	X
Thryptomene sp. Wandana	P3	1	275331 mE 6950878 mN	1 plant recorded in a 10m x 10m area.	X
Thryptomene sp. Wandana	P3		275378 mE 6950887 mN	30-70% canopy cover in Quadrat 2, of which 25% were recorded dead.	X
Thryptomene sp. Wandana	P3		275443 mE 6950553 mN	Opportunistic collection.	$\sqrt{}$
Thryptomene sp. Wandana	P3		275182 mE 6950065 mN	30-70% canopy cover in Quadrat 3 (30% dead).	$\sqrt{}$
Thryptomene sp. Wandana	P3	1	274771 mE 6949758 mN	Opportunistic collection.	$\sqrt{}$
Thryptomene sp. Wandana	P3		273845 mE 6950088 mN	Common mid-storey species in Vegetation Type 1 at this location (30-70% canopy cover).	$\sqrt{}$
Thryptomene sp. Wandana	P3		273714 mE 6950350 mN	Opportunistic collection.	
Thryptomene sp. Wandana	P3		273778 mE 6950444 mN	Opportunistic collection.	V



Taxon	Conservation Code	Quantity Found	Location*	Comment	Record Inside (√) or Outside (X) Project Area
Thryptomene sp. Wandana	P3		275191 mE 6951577 mN	Opportunistic collection.	X
Philotheca kalbarriensis	P2	2	275321 mE 6950882 mN	Opportunistic collection.	X
Philotheca kalbarriensis	P2	30	274653 mE 6949857 mN	Opportunistic collection.	√
Philotheca kalbarriensis	P2	4	274626 mE 6949893 mN	Opportunistic record.	√
Philotheca kalbarriensis	P2		275378 mE 6950887 mN	2% canopy cover in Quadrat 2.	X
Wurmbea murchisoniana	P4		275509 mE 6950803 mN	Located in micro-habitat outside Project Area, within seasonally inundated clay hollow.	X
Wurmbea murchisoniana	P4		275523 mE 6950747 mN	Located in micro-habitat in the north-east corner of Project Area, in small seasonally inundated clay hollow.	√

(*Australian Geocentric 1994 (GDA94), Zone 50 K)



3.3.6 Fauna Records

A summary of the previous report indicates:

- Eight fauna species (five birds and three mammals) were recorded during the reconnaissance fauna survey. Two introduced species, the European Rabbit and Feral Goat, were recorded in the Project Area;
- No threatened fauna species were recorded in the Project Area during the reconnaissance fauna survey;
- A total of four habitat types were recorded in the Project Area.

3.3.7 Threatened Fauna Assessment

The results from the Field Assessment (GHD 2009) indicated that the following:

Malleefowl

That the Project Area comprised of a suitable habitat, this being woodlands and shrublands.
 However, no nest mounds were recorded in the Project Area by GHD (2009).

Spiny Tailed Skink

 That the Project Area contains optimal habitat for this species, an absence of refuge sites (due to the lack of hollow logs) is present in the Project Area. This species may occur in the vicinity of the Project Area as determined by GHD (2009).

Shielded Backed Trapdoor Spider

Based on the disturbed nature of much of the Project Area, this species was considered unlikely to
occur with this area. Please note that the GHD (2009) reconnaissance fauna survey did not include
an assessment of invertebrate species.

3.4 2011 Desktop Threatened Fauna Assessment

A *NatureMap* search was undertaken (11/10/2011) to determine the most recent recorded locations of Malleefowl, Western Spiny-tailed Skink and Shielded-backed Trapdoor Spider closest to the Project Area. A summary their known locations are shown in Table 3.

Table 3 Nature Map Assessment of Threatened Fauna

Species	SLK 145.6		
	Nearest	Likelihood of Occurrence in survey area	
Malleefowl	5 km SW	Possible – records south of the Project Area along	
	5 km W	the North West Coastal Highway west of the Project Area.	
Western Spiny-tailed Skink	>125 km N or S	Unlikely – records near Bowgada and Perenjori on Wubin - Mullewa Road	
Shield-backed Trapdoor Spider	10 km W	Possible- records near the Kalbarri National Park, North West Coastal Highway.	



3.4.1 Habitat Requirements for Targeted Fauna

This project also includes a literature review of the three known threatened fauna occurring within the Project Area.

Malleefowl

Conservation Status- Vulnerable, Listed Migratory [EPBC Act 1999] and Schedule 1 [WC Act 1950].

The Malleefowl is a large and distinctive ground-dwelling bird that grows up to 60 cm in length and can weigh up to 2.5 kg. The Malleefowl occurs in semi-arid and arid zones of temperate Australia, where it occupies shrublands and low woodlands that are dominated by mallee vegetation. In Western Australia the Malleefowl is mostly located to the south and west of a line extending from Cape Farquhar, which lies north of Carnarvon, to the Eyre Bird Observatory in the south-east of Western Australia (DSEWPC, 2009).

Western Spiny-tailed Skink

Conservation Status – Schedule 1 [WC Act, 1950]; Vulnerable [DEC, 2010]; Endangered [EPBC Act].

The Western Spiny-tailed Skink (*Egernia stokesii* subsp. *badia*) (the Skink) occurs in the southern Murchison and in the northern Wheatbelt from Mullewa south to Kellerberrin and east of the Wheatbelt in the Yalgoo region (Karara Mining Ltd, 2009; Department of Environment, Water, Heritage and the Arts (DEWHA, 2009).

Suitable habitat for this species is usually within eucalypt woodland where refuge sites occur in and around trees such as York Gum (*Eucalyptus loxophleba*), Salmon Gum (*E. salmonophloia*) and Gimlet (*E. salubris*) under bark, in root hollows, fallen logs, crevices and rocky areas (Karara Mining Ltd, 2009; DSEWPC, 2009). However, it has also been found to opportunistically utilise the habitat afforded by sheets of corrugated iron left lying on the ground or piles of cleared or fallen logs, rocks and soil beside roadworks or abandoned buildings.

Populations inhabit woodland patches as small as one hectare and completely surrounded by wheat fields (DSEWPC, 2009). Specimens have also been found under limestone slabs in low, open heath and under corrugated iron (DoEWPnC, 2009).

The Skink lives in spatially and temporally stable groups of up to 17 members and diet is not known, though the species *Egernia stokesii* is known to be omnivorous (Department of Sustainability, Environment, Water, Population and Community (DSEWPaC, 2011).

The major threat to the Skink is considered to be the clearing of habitat (DEHWA, 2009).

Shielded-backed Trapdoor Spider

Conservation Status - Schedule 1 [WC Act 1950]

The Shield-backed Trapdoor Spider (*Idiosoma nigrum*) is in decline in its patchy distribution through the northern and central Wheatbelt and coastal plain. It is a long-lived species that is very sensitive to disturbance. The species burrows in heavy clay soil of York Gum (*Eucalyptus loxophleba*) and Jam (*Acacia acuminata*) forests. Their burrows comprise of a thin trapdoor made up of a fan of twiglines in litter (DSEWPaC, 2009).



2011 Field Assessment

4.1 Results of Flora Investigation

The targeted flora assessment was undertaken at the start of October 2011. The survey was conducted during the period of the year when the *Thryptomene* sp. Wandana, *Philotheca kalbarriensisi* and *Wurmbea murchisoniana* were flowering (Figure 7).

The Project Area was surveyed using a grid sampling pattern, with walking transects sampled in an east-west pattern across the material site. Due to the high numbers of plants observed, GPS data points represent the centre of a five to 15 metre radius where plants were counted.

A total of two conservation significant flora taxa were recorded during the 2011 field survey (*Thryptomene* sp. Wandana and *Philotheca* kalbarriensis). *Wurmbea murchisoniana* was not recorded within the Project Area. GHD (2009) previously recorded this species outside Project Area.

4.1.1 Priority Flora Species Records

Philotheca kalbarriensis

Philotheca kalbarriensis (Priority 2) is a shrub to one metre high, with white flowers present in August (Plate 1). It prefers yellow sandy clay and is usually found associated with Acacia acuminata scrub. Its known distribution includes the Geraldton Sandplains bioregion (DEC, 2009a). According to the Australia's Virtual Herbarium (2009) there are six records of the species, Philotheca kalbarriensis, mapped from approximately 30 km north-west of Mullewa to approximately 20 km north-east of Eurardy, within WA.





Plate 1: Philotheca kalbarriensis (P2)

Philotheca kalbarriensis (Priority 2) was recorded in two different locations by GHD (2009). In the 2011 field survey a total 45 individual plants were recorded in the Project Area (Figure 8). Refer to Table 6 for location of these plants. Habitat for this species that was recorded in 2009 indicated that it occurs both inside and outside of the Project Area. The 2009 estimated survey extent is considered to be an underrepresentation in the local and regional area. The 2011 survey indicates that this species is more widely spread than previously thought. As such, GHD considers it unlikely for the proposed works to significantly impact on the species in the local and regional area, as the population within the Project Area only represents a small percentage of plants found within the region.

Thryptomene sp. Wandana (Priority 3)

Thryptomene sp. Wandana (M.E. Trudgen 22016) (Priority 3) was formerly known as *Thryptomene ninghanensis* (Priority 1) in the 2009 survey. The name change reflects an update to the taxonomic and nomeclatural processes applied throughout the Western Australian Herbarium collection. This taxon is a shrub that grows to 0.75 to 1.5 metres high with pink, white and red flowers occurring from July to September (Plate 2). It prefers a habitat of yellow sand, red clay and sand dunes. Its known distribution includes the Yalgoo and Geraldton Sandplains bioregions (DEC, 2009a). According to the Australia's Virtual Herbarium (2009) there are 15 records of the taxon *Thryptomene* sp. Wandana (Priority 3) with the majority of these records occurring between Eurardy in the north and East Yuna Nature Reserve in the south, with a disjunct record south-west of Paynes Find.





Plate 2: Thryptomene sp. Wandana (Priority 3)

During the field survey *Thryptomene* sp. Wandana (Priority 3) was observed in the same area and habitat that was previously recorded by GHD (2009). A total of 6,553 plants were recorded during the field survey, of which 4,229 were recorded from the proposed material extraction area and 221 plants recorded in areas proposed for rehabilitation Figure 2. This species was also recorded outside the vicinity of the Project Area. A number of plants occurring within the Project Area were considered to be in juvenile form. Within and adjacent to the Project Area *Thryptomene* sp. Wandana was recorded on pale sandy soils. This species was also recorded in areas subjected to historical disturbance and in areas of rehabilitation. An average of 508 plants were recorded per hectare within the Project Area.

GHD considers this species population within the regional area to be unlikely impacted by the proposed works. The population only represents 4.38% of the total population occurring within and surrounding the Project Area. Refer to Figure 6 for the likely habitat of *Thryptomene* sp. Wandana within the surveyed area. Figure 8 provides individual locations of plants recorded during the 2011 survey occurring within the Project Area.

Wurmbea murchisoniana (Priority 4)

Wurmbea murchisoniana (Priority 4) is a cormous, hermaphroditic, perennial herb, growing 0.1 to 0.26 m high and flowering white in July through to September. It prefers a habitat of clay, sandy clay and loam in seasonally inundated clay hollows and rock pools (DEC, 2009a). According to Australia's Virtual Herbarium (2009) there are 25 records of the species, *Wurmbea murchisoniana*, mapped from approximately 150 km east of Norseman in the south to Eurardy Station in the north, within WA.



Wurmbea murchisoniana was not recorded in the Project Area during the October 2011 survey. However, GHD (2009) recorded two locations of this species one inside and one outside the Project Area. The first location recorded was observed to be a monoculture of *Wurmbea murchisoniana* within an area of approximately 500 m². The second location recorded inside the Project Area and was observed to be growing in a small inundated clay hollow on the north eastern edge of the Project Area boundary.

GHD considers that this species will not be impacted by the proposed works, because it was recorded in locations outside the proposed pit expansion (Figure 7).

4.2 Fauna Investigation

An assessment of the factors that were likely to influence the survey design were assessed at the EPA (2004b) factors (Table 4).

Table 4 Factors Likely to Influence the Survey Design from EPA (2004b)

Factor	Relevance	Assessment
Degree of habitat degradation or clearing within region	The Project Area contains Local Governement Authority (LGA) 98.85% of the pre-European vegetation extent remaining.	Indicates that potential impact for the proposed project is considered to be Low.
Size/scale of proposal/impact	Clearing will be minimised where possible. Likely impact will be a maximum of 4.45 hectares.	Indicates that potential impact for the proposed project is considered to be Low.
Rarity of vegetation and landforms	The Project Area contains LGA 98.85% of the pre-European vegetation extent remaining.	Indicates that potential impact for the proposed project is considered to be Low.
Significant habitats	The vegetation and area characteristic indicates that significant habitats are likely to occur.	Indicates that potential impact for the proposed project is considered to be Moderate.
Refugia	GHD (2009) indicated that the characteristics of the area could serve as refugia for Western Spiny-tailed Skink, Malleefowl and Shielded-back Trapdoor Spider.	Indicates be minor loss of refugia vegetation and associated foraging resources. No threatened species were recorded in the Project Area. This is considered to be Moderate.
Fauna protected under International agreements or treaties, Specially Protected or Priority Fauna	Threatened fauna known to occur within vicinity of Project Area. Reconnaissance surveys (GHD, 2009) did not record the presence of threatened fauna.	Indicates that potential impact for the proposed project is considered to be Low.
Other significant fauna or fauna	Reconnaissance surveys (GHD, 2009) did not record the presence of	Indicates that potential impact for the proposed project is considered to be



Factor	Relevance	Assessment
assemblages	otherwise significant fauna.	Low.
Size of remnant and condition / intactness of habitat and faunal assemblage	Area is a relatively small remnant in a fragmented landscape.	Indicates that potential impact for the proposed project is considered to be Low.
Ecological Linkage	The Project Area is not directly connected to adjoining areas, but forms part of a minor ecological linkage with the Kalbarri National Park and surrounding reserves.	Indicates that potential impact for the proposed project is considered to be Low.
Heterogeneity or complexity of the habitat and faunal assemblage	The Project area and/or its immediate surrounds are less complex and relevant to the characteristics of the local and regional scale.	Indicates that potential impact for the proposed project is considered to be Low.

The assessments made against the EPA 2004b guidance for the Assessment of Environment factors indicates that the impact of the project was mainly low.

4.2.1 Field Survey Methodology

Non-systematic Sampling Methods

Rare and threatened species may have a patchy, disparate distribution through landscapes. To provide the best opportunity to determine the presence and relative prevalence of these species in small survey areas the use of non-systematic targeted approaches is optimal.

Non-systematic sampling was undertaken at each of the Project Area habitat types noted in 2009 and comprised of diurnal searches for amphibians, reptiles and mammals. Surveys comprised of searching ground layer (overturning logs, rocks and leaf litter) and low vegetation (under bark and in tree stumps) and recording all individuals observed. Species presence was determined via secondary evidence, in the form of scats, tracks, burrows, nests and remains.

Wherever possible numbers of individuals, habitat use and other relevant information was recorded. This is in line with the Department of Environment and Conservation (*DEC*) Standard Operating Procedure – Observing animals from secondary signs (2009). The Project Area was surveyed on foot.

Table 5 Threatened Targeted Survey Focus

Species	Habitat	Forage/Food Sources
Malleefowl	Low woodlands	Seeds
	Mallee vegetation	Invertebrates
		Lerps
Western Spiny-tailed Skink	Fallen timber, man-made	Insects
	debris, hollow logs	Spiders
	Latrine piles	-1



Species	Habitat	Forage/Food Sources
Shield-backed Trapdoor Spider	Relatively undisturbed woodlands with Acacia shrublands on heavy clay soils.	Ants
	Permanents layer of leaf litter.	
	Burrows with twiglines.	

4.2.2 Taxonomy and Nomenclature

Nomenclature used in this report follows that used by the Western Australia Museum *NatureMap* program, as it is deemed to contain the most up-to-date species information for Western Australia for groups Reptiles, Amphibians and Mammals.

4.2.3 2011 Targeted Fauna Assessment

A targeted fauna survey was undertaken in conjunction with the targeted flora survey. It was undertaken on a dry and moderately hot day in October 2011. There was no conservation significant fauna or evidence of their existence recorded in both 2009 and 2011 field assessments. The northern extent of the Project Area comprises of suitable habitat type for the Western Spiny-tailed Skink. This section of the Project Area was characterised by open woodlands containing hollow logs bark, as shown in Plate 3. However, there was no evidence to suggest that the Western Spiny-tailed Skink occurred within the Project Area.



Plate 3: Potential Western Spiny-tailed Skink Habitat (Loc. 274578, 6950717).

No nesting mounds or scratchings of the Malleefowl were recorded in the Project Area.

No twiglines, trapdoor holes or holes in tree trunks (e.g. Aganippe spp.) were recorded from the Project Area.



4.2.4 2011 Opportunistic Fauna Survey Records

A total of 12 birds, three mammals and two reptiles were recorded at SLK 145.6 survey in 2009 and 2011 field assessments. One Migratory Listed EPBC Act species was recorded in the Project Area. The Black-faced Cuckoo-shrike is considered common in Australia and is not considered threatened. Three introduced species were recorded in the Project Area:

Felis catus CatCapra hircus Goat

• Oryctolagus cuniculus Rabbit



Clearing of Native Vegetation

5.1 Vegetation Clearing

Clearing applications are assessed against ten principles outlined in Schedule 5 of the *Environmental Protection Amendment Act 2003*. These principles aim to ensure that all potential impacts resulting from removal of native vegetation can be assessed in an integrated way. The principles address three main environmental areas:

- Biodiversity significance;
- Land degradation; and
- Ground and surface water quality.

These principles apply to all lands throughout Western Australia. If the project involves significant impacts other than on native vegetation, or the clearing is exempt under Section 51C but is considered likely to have a significant impact it should be referred to the EPA for consideration.

Any clearing of native vegetation requires a permit under Part V of the *Environmental Protection Act* 1986 except where exemptions apply under Schedule 6 of the *Act* or are prescribed in the *Environmental Protection (Clearing of Native Vegetation) Regulations 2004.* These exemptions do not apply in Environmentally Sensitive Areas (ESAs).

5.1.1 Assessment Against the Ten Clearing Principle

The Project was assessed against the Ten Clearing Principles (Appendix D) and found to be not at variance with any of the principles.

Clearing Principle (a) states "Native vegetation should not be cleared if it comprises of a high level of biodiversity." This principle includes an examination of plant species. Three Priority Flora taxa were identified by GHD (2009): *Philotheca kalbarriensis* (Priority 2); *Thryptomene ninghanensis* (Priority 1); and *Wurmbea murchisoniana* (Priority 4).

Thryptomene sp. Wandana was recorded in the 2011 survey in the preferred habitat area as identified in by GHD (2009). The survey conducted in October 2011 recorded a total of 4,450 plants within the Project Area at a density of 508 plants per hectare within the proposed pit expansion of the Project Area. The highest density was recorded in the eastern Area of Interest, at a density of 944.58 plants per hectare.

Thryptomene sp. Wandana was recorded in the Project Area are likely to be under threat by the proposed works. However, the population recorded in the Project Area for proposed works is only 4.37% of the total recorded plants occurring within the study boundary. This is based on the total area of 200 hectares, *T.* sp. Wandana preferred habitat (Figure 5) and based on the average population of 508.38 plants/ha, totally 101,673 plants.

In addition, this is the most known northern extent for this species to occur, as this species has been recorded in Wandana Nature Reserve, Dartmore Road, Bulla, McGauran Nature Reserve, Mount Singleton, Ninghan district, Coolcalalaya Station and the Murchison River.



Philotheca kalbarriensis was recorded in low numbers in the area and surroundings. GHD considers that this species will not be impacted by the proposed works as they occur in greater numbers outside the Project Area. This Project is considered to be unlikely at variance with the clearing principle.



6. Requirement for Referral or Other Clearances

The results of the targeted fauna and flora survey indicate that the project is considered not likely to require referral to the Environmental Protection Authority (EPA) or Department of the Sustainability, Environment, Water, Heritage and the Arts (DSEWHA), based on the clearing of native vegetation and flora within the Project Area.

GHD considers that the clearing of vegetation for this project should be granted under the current Main Roads clearing permit.



7. Conclusion and Recommendations

7.1 Conclusion

Based on the outcome of the desktop and field assessments, the following conclusions are made:

- The vegetation of the Project Area is identified by Beard (1976) as likely to contain Vegetation
 Association 365, which is described as 'Shrublands; bowgada and jam scrub with scattered York
 gum and red mallee;
- This Vegetation Association is considered to be of Least Concern, with 97.4% (12,550 ha) of the
 pre-European extent remaining at the Local Government Area (LGA) level (Shire of Northampton).
 At a State, IBRA and Sub-IBRA this vegetation type is considered of *Least Concern*;
- Vegetation condition throughout the Project Area ranged from Condition 1 2 (*Pristine or Nearly So Excellent*) to Condition 6 (*Completely Degraded*). The main disturbance factor was from historical clearing for the purpose of material extraction. During the flora survey it was noted that areas of vegetation within the Project Area exhibited signs of fire and drought disturbance;
- No Threatened (Declared Rare) Flora species were recorded during the 2011 field survey.
 However, two Priority Flora taxa were recorded in the 2011 field survey: Thryptomene sp. Wandana (Priority 3) and Philotheca kalbarriensis (Priority 2);
- GHD (2009) recorded location of Wurmbea murchisoniana (Priority 4), outside the area of impact; and
- The proposed works are unlikely to be at variance with Condition (a) of the Ten Clearing Principles, which states that, "Native vegetation should not be cleared if it comprises of a high level of biological diversity." The proposed works will only impact on 4.38% of the total known population that occurs within the Project Area and preferred habitat.

The woodlands and shrublands are considered a suitable habitat for Malleefowl. However, no nest mounds were recorded within the vicinity of the Project Area during 2009 and 2011 field survey. The probability of this species occurring within the Project Area is considered unlikely.

- The northern extent of the Project Area comprised of suitable habitat type for the Western Spinytailed Skink. This section of the Project Area was characterized by tall shrublands comprising of hollow logs and under bark, as shown in Plate 3;
- Western Spiny-tailed Skink was not recorded in 2009 and 2011 field surveys;
- There are no previous known records to suggest that they occur within the Project Area. The closest known record occurs near Bowgada and Perenjori on Wubin Mullewa Road (>125 km);
- GHD considers that the probability of this species occurring within the Project Area is considered unlikely; and
- Potential habitat occurs within the Project Area for this species, however, due to the disturbed
 nature of the Project Area GHD considers that the probability of this species occurring within the
 Project Area is considered unlikely. This species was not recorded in 2009 and 2011 field surveys;



7.2 Recommendations

GHD recommends that where any standing vegetation is removed in the proposed pit expansion area, this is spread over areas proposed to be rehabilitated to enhance to regrowth of Priority Flora from seed stock. The use of mulching removed vegetation and respreads topsoil in areas to be rehabilitated is suggested.



8. Limitations

8.1 Survey Limitations

The GHD field survey was carried out during only one season, and in one year. Some flora species, such as annuals, are only available for collection at certain times of the year, and others are only identifiable at certain times (such as when they are flowering). Additionally, climatic and stochastic events (such as fire) may affect the presence of plant species. Species that have a very low abundance in the area are more difficult to locate, due to above factors. The survey was limited to the Project Area and the plants were only observed within the area. Areas of the Project Area were targeted on the basis of pre-existing habitat location identified from aerial photography and location of these species.

8.2 Report Limitations

This report presents the results of a targeted flora and fauna survey, and desktop findings, prepared for the purpose of this commission. The data and advice provided herein relate only to the project described herein and must be reviewed by a competent scientist before being used for any other purpose. GHD accepts no responsibility for other use of the data.

Where reports, searches, any third party information and similar work have been performed and recorded by others the data is included and used in the form provided by others. The responsibility for the accuracy of such data remains with the issuing authority, not with GHD.

For these investigations GHD has conducted desktop data searches and a field survey. The conclusions of this report were based on the information gathered during these investigations and thus reflect the environment of the survey area at the time of survey.

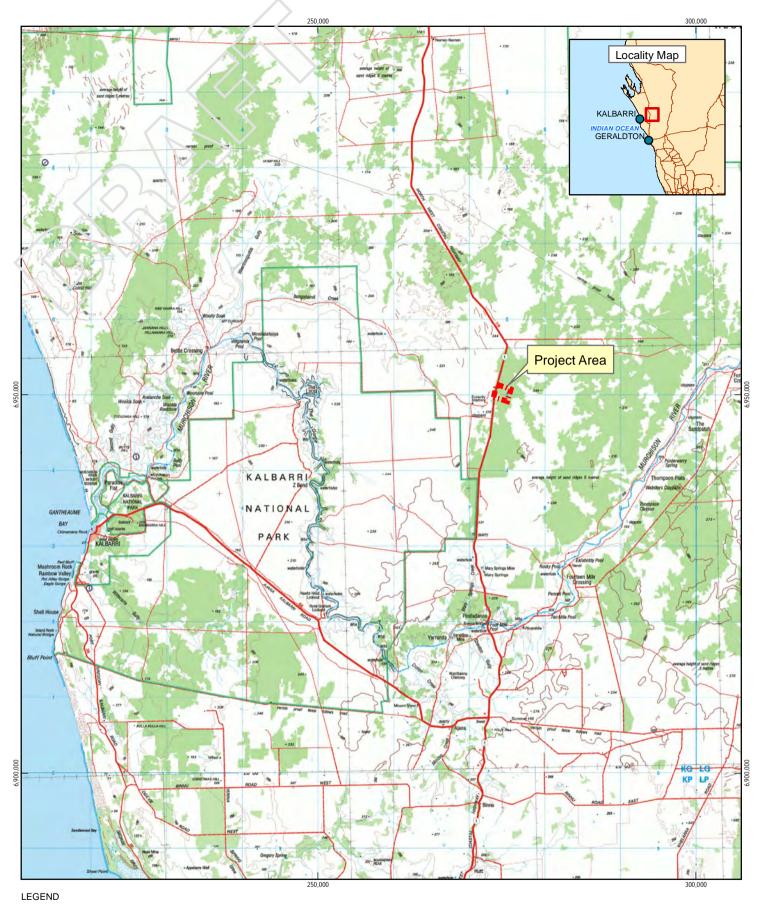


9. References

- Australian Government: Department of Sustainability, Water, Population and Communities (DSEWPaC, 2009). EPBC Act List of Threatened Fauna. http://www.environment.gov.au/cgibin/sprat/public/publicthreatenedlist.pl?wanted=fauna
- Department of Environment and Conservation (DEC) (2009) Standard Operating Procedure Observing animals from secondary signs – version 1.0 (May 2009)
- Environmental Protection Authority (2000). Environmental Protection of Native Vegetation in Western Australia: Clearing of Native Vegetation, with Particular Reference to the Agricultural Area. Government of Western Australia, December 2000.
- Environmental Protection Authority (EPA)(2004a) Guidance for the Assessment of Environmental Factors (in accordance with the Environmental Protection Act 1986). Terrestrial Flora and Vegetation Surveys for Environmental Impact Assessment in Western Australia. Guidance Statement No.51. June 2004. Western Australia
- Environmental Protection Authority (EPA) (2004b) Guidance for the Assessment of Environmental Factors (in accordance with the Environmental Protection Act 1986). Terrestrial Fauna Surveys for Environmental Impact Assessment in Western Australia. Guidance Statement No.56. June 2004. Western Australia
- GHD (2009) Unpublished Report: Main Roads Western Australia Strategic Material Area North West Coastal Highway SLK 145.6 Flora and Fauna Survey.
- Government of Western Australia. (2010). CAR Analysis Report 2009. Accessed [February 2012]. WA Department of Environment and Conservation, Perth.
 - https://www2.landgate.wa.gov.au/slip/portal/services/files/carreserveanalysis2009.xls



Appendix A



Project Area

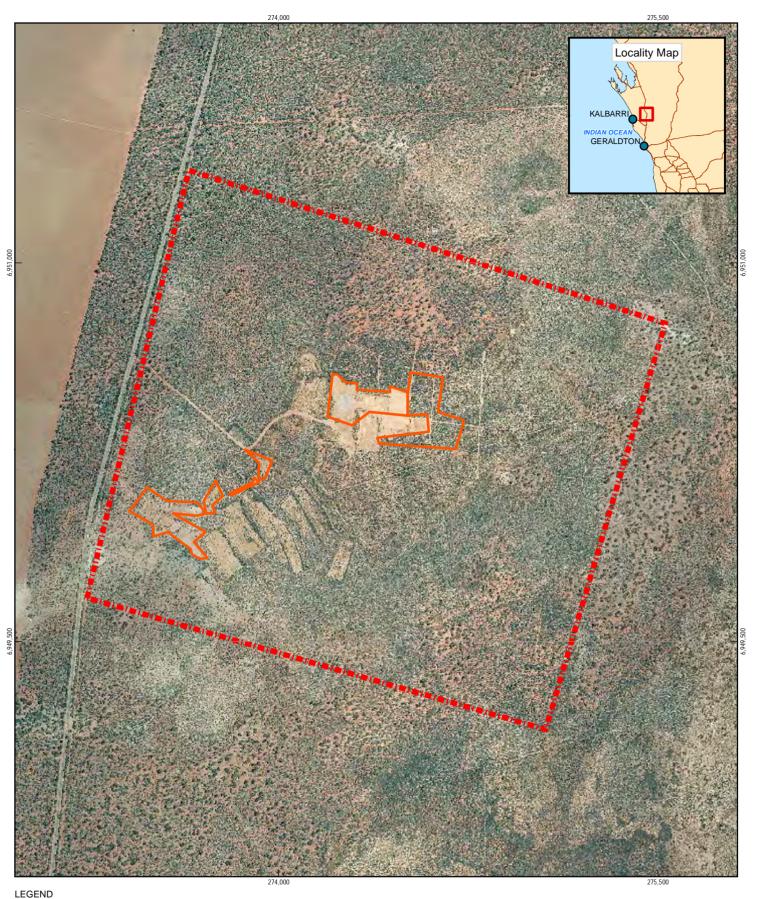
1:500,000 at A4 Kilometres Map Projection: Transverse Mercator Horizontal Datum: GDA 1994 Grid: GDA 1994 MGA Zone 50



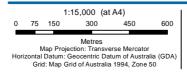


Main Roads Western Australia North West Coastal Highway SLK 145.6 Revision Date 12 Mar 2012 Targeted Flora and Fauna Survey

Locality Map



Area of Interest Project Area



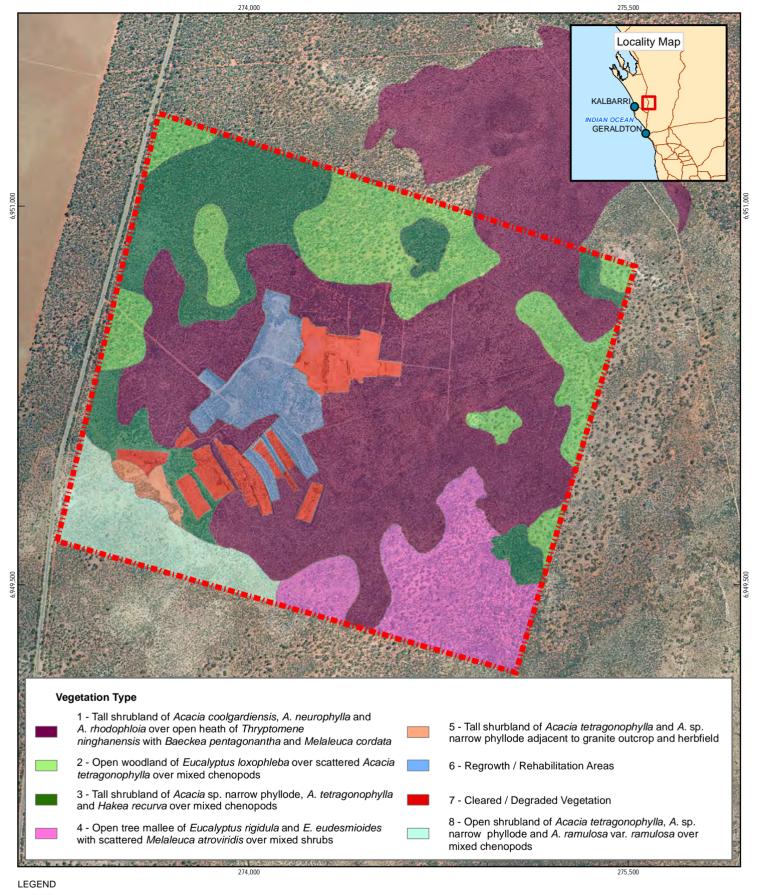




Main Roads Western Australia North West Coastal Highway SLK 145.6 Targeted Flora and Fauna Survey

Job Number | 61-27517 Revision 0 Date 12 Mar 2012

Project Area



Project Area

1:15,000 (at A4) 300 600 Metres
Map Projection: Transverse Mercator
Horizontal Datum: Geocentric Datum of Australia (GDA)
Grid: Map Grid of Australia 1994, Zone 50

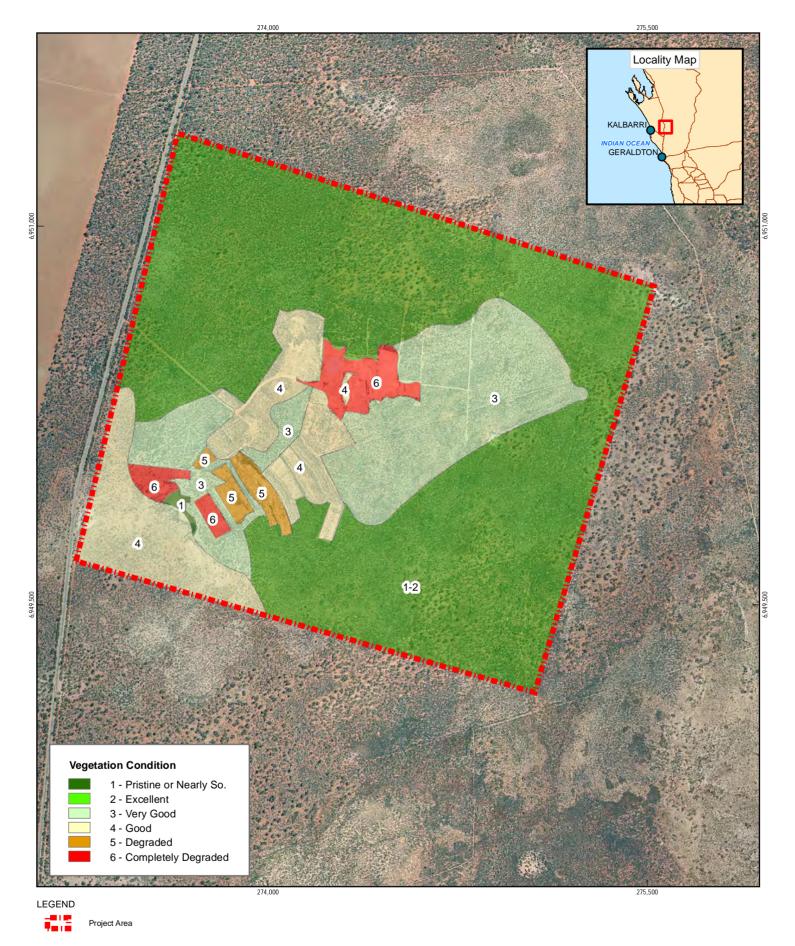






Main Roads Western Australia North West Coastal Highway SLK 145.6 Targeted Flora and Fauna Survey

Location and Extent of Vegetation Communities Job Number 61-27517 Revision 0 Date 12 Mar 2012



1:15,000 (at A4) 150 300 600 Metres
Map Projection: Transverse Mercator
Horizontal Datum: Geocentric Datum of Australia (GDA)
Grid: Map Grid of Australia 1994, Zone 50

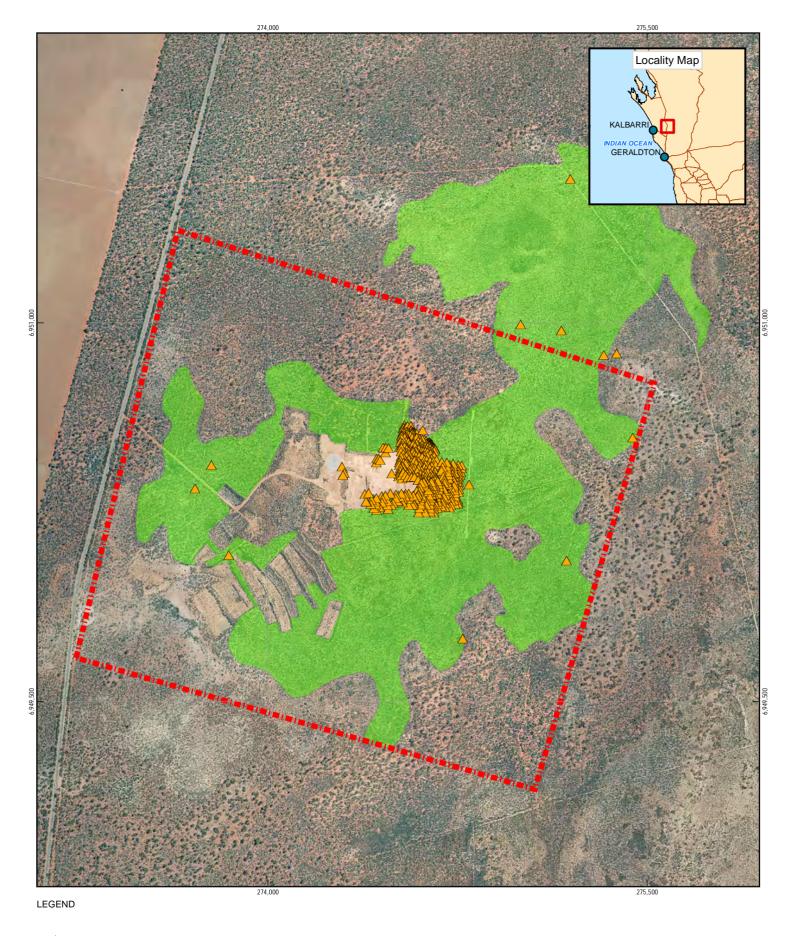




Main Roads Western Australia North West Coastal Highway SLK 145.6 Targeted Flora and Fauna Survey

Job Number | 61-27517 Revision 0 Date 12 Mar 2012

Vegetation Condition



Thryptomene sp. Wandana Thryptomene sp. Wandana habitat

Project Area

1:15,000 (at A4) 300 600 Metres
Map Projection: Transverse Mercator
Horizontal Datum: Geocentric Datum of Australia (GDA)
Grid: Map Grid of Australia 1994, Zone 50



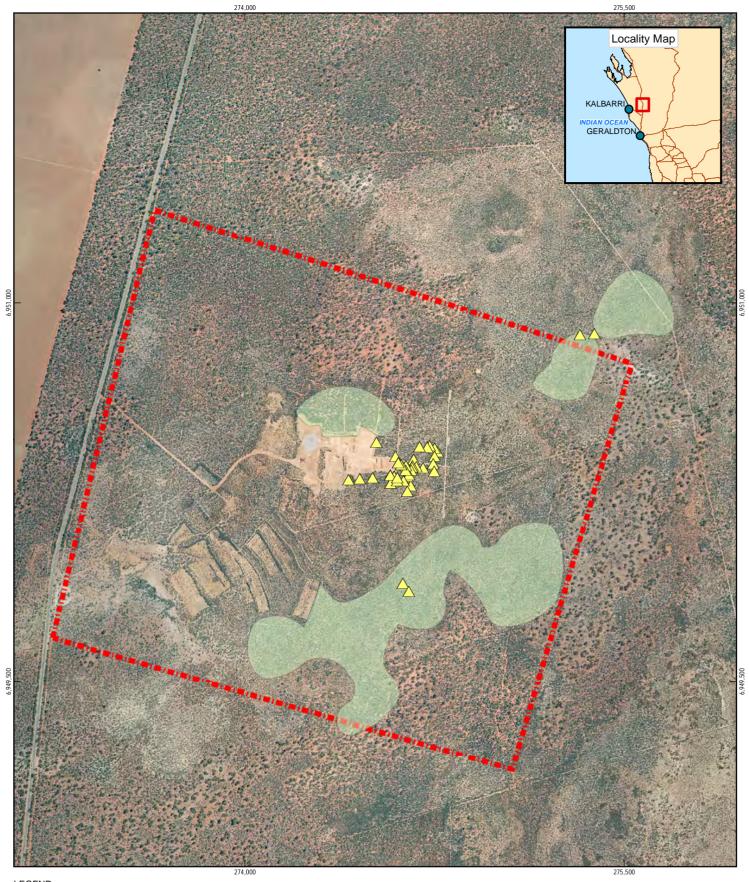




Main Roads Western Australia North West Coastal Highway SLK 145.6 Targeted Flora and Fauna Survey

Job Number | 61-27517 Revision 0 Date 12 Mar 2012

Thryptomene sp. Wandana



LEGEND



Project Area



Philotheca kalbarriensis (P2)
Philotheca kalbarriensis habitat

1:15,000 (at A4)
0 75 150 300 450 600

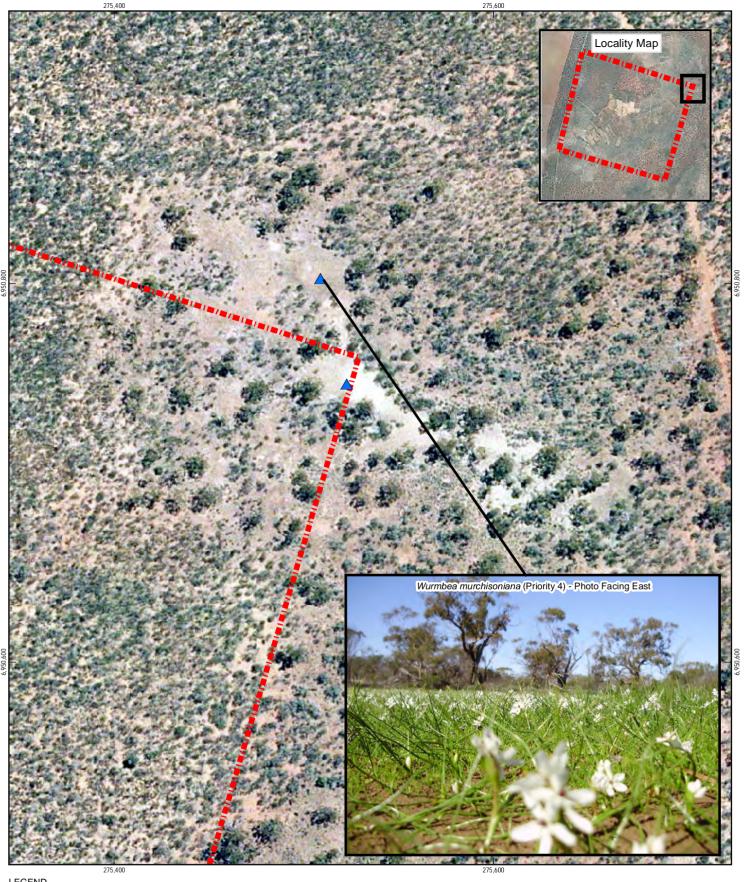
Metres
Map Projection: Transverse Mercator
Horizontal Datum: Geocentric Datum of Australia (GDA)
Grid: Map Grid of Australia 1994, Zone 50





Main Roads Western Australia North West Coastal Highway SLK 145.6 Targeted Flora and Fauna Survey Habitat of

Philotheca kalbarriensis




LEGEND



Wurmbea murchisoniana (P4)

Project Area










Main Roads Western Australia North West Coastal Highway SLK 145.6 Targeted Flora and Fauna Survey


Job Number | 61-23875

Revision 0 Date 12 Mar 2012

Habitat of Wurmbea murchisoniana







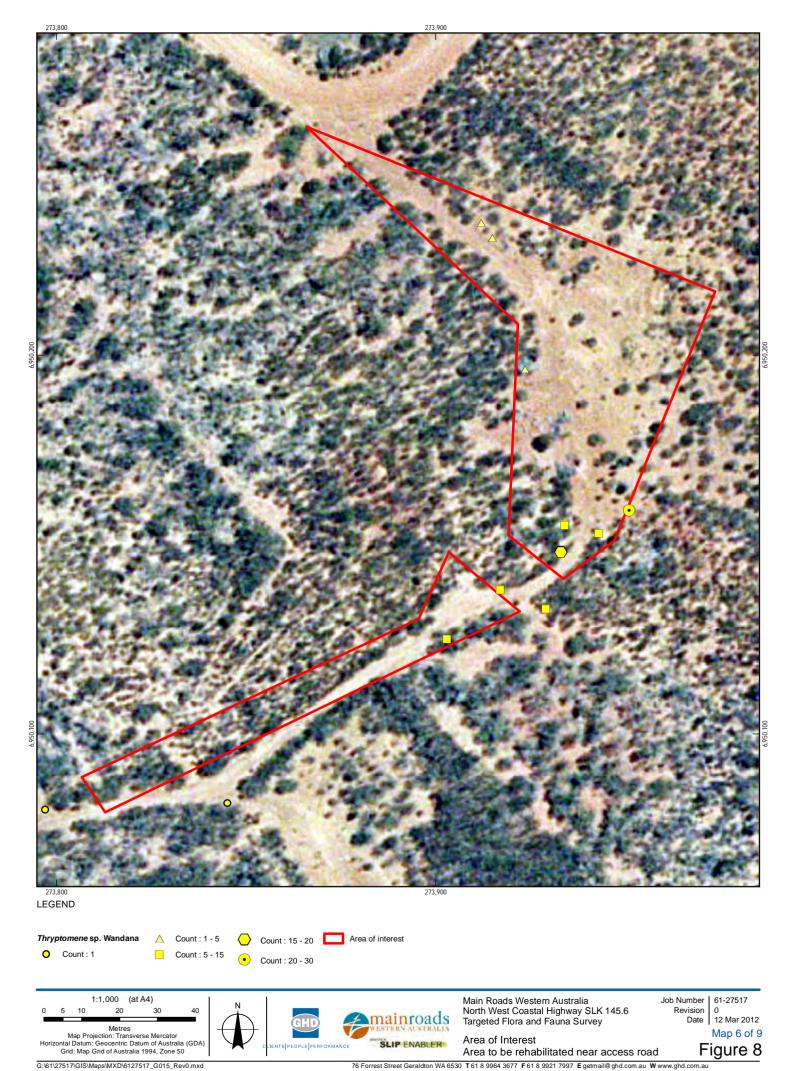


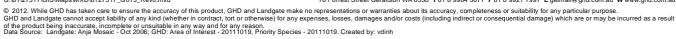
Area of Interest Pit expansion

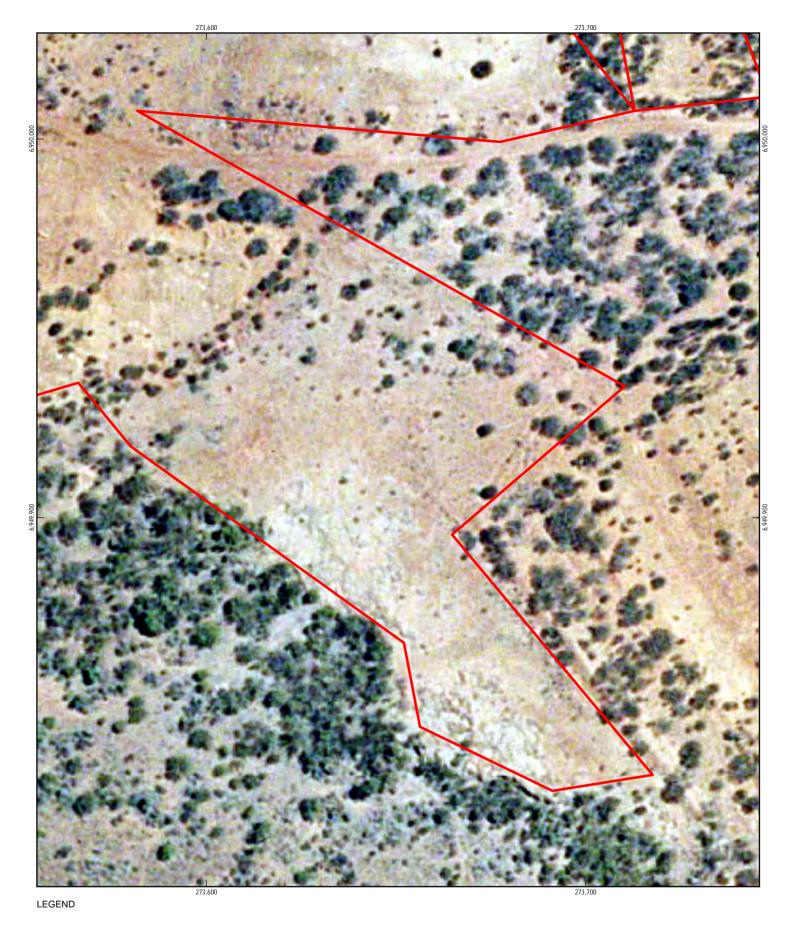












Area of interest

1:1,000 (at A4) Metres Map Projection: Transverse Mercator Horizontal Datum: Geocentric Datum of Australia (GDA) Grid: Map Grid of Australia 1994, Zone 50






Main Roads Western Australia North West Coastal Highway SLK 145.6 Targeted Flora and Fauna Survey

Job Number | Revision Date

61-27517 0 12 Mar 2012 Map 7 of 9

Area of Interest Area to be rehabilitated at southern end



Area of interest

1:1,000 (at A4) Metres Map Projection: Transverse Mercator Horizontal Datum: Geocentric Datum of Australia (GDA) Grid: Map Grid of Australia 1994, Zone 50





Main Roads Western Australia North West Coastal Highway SLK 145.6 Targeted Flora and Fauna Survey


Area of Interest

Job Number 61-27517 Revision Date 0 12 Mar 2012

Map 8 of 9



Area of interest







Main Roads Western Australia North West Coastal Highway SLK 145.6 Targeted Flora and Fauna Survey

Revision Date

Job Number | 61-27517 0 12 Mar 2012 Map 9 of 9

Area of Interest Area to be rehabilitated at southern end



Appendix B

Flora



Table 6 Eurardy Station North West Coastal Highway 145.6 Location of Conservation Significant Flora

Family	Genus	Species	Common Name	Status	Plant Count	Easting	Northing
Myrtaceae	Thryptomene	sp. Wandana (M.E. Trudgen MET 22016)		P3	5	274521	6950507
Myrtaceae	Thryptomene	sp. Wandana (M.E. Trudgen MET 22016)		P3	1	274548	6950502
Myrtaceae	Thryptomene	sp. Wandana (M.E. Trudgen MET 22016)		P3	21	274540	6950596
Myrtaceae	Thryptomene	sp. Wandana (M.E. Trudgen MET 22016)		P3	1	274536	6950583
Myrtaceae	Thryptomene	sp. Wandana (M.E. Trudgen MET 22016)		P3	1	274539	6950585
Myrtaceae	Thryptomene	sp. Wandana (M.E. Trudgen MET 22016)		P3	1	274548	6950583
Myrtaceae	Thryptomene	sp. Wandana (M.E. Trudgen MET 22016)		P3	1	274548	6950585
Myrtaceae	Thryptomene	sp. Wandana (M.E. Trudgen MET 22016)		P3	1	274545	6950583
Myrtaceae	Thryptomene	sp. Wandana (M.E. Trudgen MET 22016)		P3	1	274543	6950583
Myrtaceae	Thryptomene	sp. Wandana (M.E. Trudgen MET 22016)		P3	1	274544	6950583
Myrtaceae	Thryptomene	sp. Wandana (M.E. Trudgen MET 22016)		P3	1	274544	6950582
Myrtaceae	Thryptomene	sp. Wandana (M.E. Trudgen MET 22016)		P3	1	274548	6950575
Myrtaceae	Thryptomene	sp. Wandana (M.E. Trudgen MET 22016)		P3	3	274550	6950577
Myrtaceae	Thryptomene	sp. Wandana (M.E. Trudgen MET 22016)		P3	1	274550	6950576
Myrtaceae	Thryptomene	sp. Wandana (M.E. Trudgen MET 22016)		P3	2	274550	6950576
Myrtaceae	Thryptomene	sp. Wandana (M.E. Trudgen MET 22016)		P3	1	274550	6950578
Myrtaceae	Thryptomene	sp. Wandana (M.E. Trudgen MET 22016)		P3	1	274549	6950581
Myrtaceae	Thryptomene	sp. Wandana (M.E. Trudgen MET 22016)		Р3	1	274549	6950580
Myrtaceae	Thryptomene	sp. Wandana (M.E. Trudgen MET 22016)		Р3	1	274549	6950578
Myrtaceae	Thryptomene	sp. Wandana (M.E. Trudgen MET 22016)		Р3	2	274551	6950574
Myrtaceae	Thryptomene	sp. Wandana (M.E. Trudgen MET 22016)		P3	1	274556	6950575



Family	Genus	Species	Common Name	Status	Plant Count	Easting	Northing
Myrtaceae	Thryptomene	sp. Wandana (M.E. Trudgen MET 22016)		P3	1	274556	6950575
Myrtaceae	Thryptomene	sp. Wandana (M.E. Trudgen MET 22016)		P3	1	274558	6950575
Myrtaceae	Thryptomene	sp. Wandana (M.E. Trudgen MET 22016)		P3	1	274562	6950571
Myrtaceae	Thryptomene	sp. Wandana (M.E. Trudgen MET 22016)		P3	1	274552	6950593
Myrtaceae	Thryptomene	sp. Wandana (M.E. Trudgen MET 22016)		P3	1	274567	6950593
Myrtaceae	Thryptomene	sp. Wandana (M.E. Trudgen MET 22016)		P3	1	274567	6950577
Myrtaceae	Thryptomene	sp. Wandana (M.E. Trudgen MET 22016)		P3	1	274568	6950574
Myrtaceae	Thryptomene	sp. Wandana (M.E. Trudgen MET 22016)		P3	1	274571	6950571
Myrtaceae	Thryptomene	sp. Wandana (M.E. Trudgen MET 22016)		P3	1	274574	6950568
Myrtaceae	Thryptomene	sp. Wandana (M.E. Trudgen MET 22016)		P3	1	274577	6950568
Myrtaceae	Thryptomene	sp. Wandana (M.E. Trudgen MET 22016)		P3	1	274577	6950565
Myrtaceae	Thryptomene	sp. Wandana (M.E. Trudgen MET 22016)		P3	1	274578	6950564
Myrtaceae	Thryptomene	sp. Wandana (M.E. Trudgen MET 22016)		P3	1	274578	6950563
Myrtaceae	Thryptomene	sp. Wandana (M.E. Trudgen MET 22016)		P3	2	274578	6950563
Myrtaceae	Thryptomene	sp. Wandana (M.E. Trudgen MET 22016)		P3	4	274582	6950561
Myrtaceae	Thryptomene	sp. Wandana (M.E. Trudgen MET 22016)		P3	4	274589	6950562
Myrtaceae	Thryptomene	sp. Wandana (M.E. Trudgen MET 22016)		P3	2	274619	6950538
Myrtaceae	Thryptomene	sp. Wandana (M.E. Trudgen MET 22016)		P3	1	274626	6950534
Myrtaceae	Thryptomene	sp. Wandana (M.E. Trudgen MET 22016)		P3	1	274634	6950527
Myrtaceae	Thryptomene	sp. Wandana (M.E. Trudgen MET 22016)		P3	2	274634	6950524
Myrtaceae	Thryptomene	sp. Wandana (M.E. Trudgen MET 22016)		P3	1	274635	6950526
Myrtaceae	Thryptomene	sp. Wandana (M.E. Trudgen MET 22016)		P3	1	274637	6950525



Family	Genus	Species	Common Name	Status	Plant Count	Easting	Northing
Myrtaceae	Thryptomene	sp. Wandana (M.E. Trudgen MET 22016)		P3	1	274640	6950526
Myrtaceae	Thryptomene	sp. Wandana (M.E. Trudgen MET 22016)		P3	2	274640	6950528
Myrtaceae	Thryptomene	sp. Wandana (M.E. Trudgen MET 22016)		P3	1	274637	6950524
Myrtaceae	Thryptomene	sp. Wandana (M.E. Trudgen MET 22016)		P3	2	274640	6950523
Myrtaceae	Thryptomene	sp. Wandana (M.E. Trudgen MET 22016)		P3	2	274640	6950520
Myrtaceae	Thryptomene	sp. Wandana (M.E. Trudgen MET 22016)		P3	1	274640	6950518
Myrtaceae	Thryptomene	sp. Wandana (M.E. Trudgen MET 22016)		P3	1	274641	6950519
Myrtaceae	Thryptomene	sp. Wandana (M.E. Trudgen MET 22016)		P3	1	274642	6950518
Myrtaceae	Thryptomene	sp. Wandana (M.E. Trudgen MET 22016)		P3	2	274642	6950519
Myrtaceae	Thryptomene	sp. Wandana (M.E. Trudgen MET 22016)		P3	1	274645	6950518
Myrtaceae	Thryptomene	sp. Wandana (M.E. Trudgen MET 22016)		P3	1	274646	6950520
Myrtaceae	Thryptomene	sp. Wandana (M.E. Trudgen MET 22016)		P3	1	274646	6950522
Myrtaceae	Thryptomene	sp. Wandana (M.E. Trudgen MET 22016)		P3	1	274649	6950520
Myrtaceae	Thryptomene	sp. Wandana (M.E. Trudgen MET 22016)		P3	7	274649	6950519
Myrtaceae	Thryptomene	sp. Wandana (M.E. Trudgen MET 22016)		P3	1	274649	6950517
Myrtaceae	Thryptomene	sp. Wandana (M.E. Trudgen MET 22016)		P3	2	274649	6950518
Myrtaceae	Thryptomene	sp. Wandana (M.E. Trudgen MET 22016)		P3	1	274645	6950518
Myrtaceae	Thryptomene	sp. Wandana (M.E. Trudgen MET 22016)		P3	2	274646	6950517
Myrtaceae	Thryptomene	sp. Wandana (M.E. Trudgen MET 22016)		P3	4	274647	6950514
Myrtaceae	Thryptomene	sp. Wandana (M.E. Trudgen MET 22016)		P3	1	274645	6950510
Myrtaceae	Thryptomene	sp. Wandana (M.E. Trudgen MET 22016)		P3	1	274647	6950510
Myrtaceae	Thryptomene	sp. Wandana (M.E. Trudgen MET 22016)		P3	2	274652	6950513



Family	Genus	Species	Common Name	Status	Plant Count	Easting	Northing
Myrtaceae	Thryptomene	sp. Wandana (M.E. Trudgen MET 22016)		P3	1	274649	6950509
Myrtaceae	Thryptomene	sp. Wandana (M.E. Trudgen MET 22016)		P3	1	274651	6950509
Myrtaceae	Thryptomene	sp. Wandana (M.E. Trudgen MET 22016)		P3	1	274652	6950511
Myrtaceae	Thryptomene	sp. Wandana (M.E. Trudgen MET 22016)		P3	4	274652	6950509
Myrtaceae	Thryptomene	sp. Wandana (M.E. Trudgen MET 22016)		P3	1	274652	6950508
Myrtaceae	Thryptomene	sp. Wandana (M.E. Trudgen MET 22016)		P3	1	274652	6950506
Myrtaceae	Thryptomene	sp. Wandana (M.E. Trudgen MET 22016)		P3	1	274656	6950504
Myrtaceae	Thryptomene	sp. Wandana (M.E. Trudgen MET 22016)		P3	4	274660	6950505
Myrtaceae	Thryptomene	sp. Wandana (M.E. Trudgen MET 22016)		P3	1	274660	6950503
Myrtaceae	Thryptomene	sp. Wandana (M.E. Trudgen MET 22016)		P3	1	274658	6950502
Myrtaceae	Thryptomene	sp. Wandana (M.E. Trudgen MET 22016)		P3	1	274662	6950499
Myrtaceae	Thryptomene	sp. Wandana (M.E. Trudgen MET 22016)		P3	17	274651	6950503
Myrtaceae	Thryptomene	sp. Wandana (M.E. Trudgen MET 22016)		P3	7	274644	6950511
Myrtaceae	Thryptomene	sp. Wandana (M.E. Trudgen MET 22016)		P3	7	274638	6950514
Myrtaceae	Thryptomene	sp. Wandana (M.E. Trudgen MET 22016)		P3	9	274628	6950518
Myrtaceae	Thryptomene	sp. Wandana (M.E. Trudgen MET 22016)		P3	6	274627	6950522
Myrtaceae	Thryptomene	sp. Wandana (M.E. Trudgen MET 22016)		P3	1	274621	6950522
Myrtaceae	Thryptomene	sp. Wandana (M.E. Trudgen MET 22016)		P3	1	274618	6950522
Myrtaceae	Thryptomene	sp. Wandana (M.E. Trudgen MET 22016)		P3	2	274612	6950540
Myrtaceae	Thryptomene	sp. Wandana (M.E. Trudgen MET 22016)		P3	6	274601	6950541
Myrtaceae	Thryptomene	sp. Wandana (M.E. Trudgen MET 22016)		P3	12	274581	6950554
Myrtaceae	Thryptomene	sp. Wandana (M.E. Trudgen MET 22016)		P3	10	274584	6950546



Family	Genus	Species	Common Name	Status	Plant Count	Easting	Northing
Myrtaceae	Thryptomene	sp. Wandana (M.E. Trudgen MET 22016)		P3	15	274568	6950551
Myrtaceae	Thryptomene	sp. Wandana (M.E. Trudgen MET 22016)		P3	2	274573	6950561
Myrtaceae	Thryptomene	sp. Wandana (M.E. Trudgen MET 22016)		P3	1	274566	6950563
Myrtaceae	Thryptomene	sp. Wandana (M.E. Trudgen MET 22016)		P3	5	274557	6950564
Myrtaceae	Thryptomene	sp. Wandana (M.E. Trudgen MET 22016)		P3	5	274554	6950568
Myrtaceae	Thryptomene	sp. Wandana (M.E. Trudgen MET 22016)		P3	7	274548	6950570
Myrtaceae	Thryptomene	sp. Wandana (M.E. Trudgen MET 22016)		P3	9	274539	6950571
Myrtaceae	Thryptomene	sp. Wandana (M.E. Trudgen MET 22016)		P3	9	274534	6950567
Myrtaceae	Thryptomene	sp. Wandana (M.E. Trudgen MET 22016)		P3	11	274540	6950565
Myrtaceae	Thryptomene	sp. Wandana (M.E. Trudgen MET 22016)		P3	8	274551	6950561
Myrtaceae	Thryptomene	sp. Wandana (M.E. Trudgen MET 22016)		P3	5	274558	6950557
Myrtaceae	Thryptomene	sp. Wandana (M.E. Trudgen MET 22016)		P3	3	274565	6950554
Myrtaceae	Thryptomene	sp. Wandana (M.E. Trudgen MET 22016)		P3	9	274572	6950546
Myrtaceae	Thryptomene	sp. Wandana (M.E. Trudgen MET 22016)		P3	19	274583	6950542
Myrtaceae	Thryptomene	sp. Wandana (M.E. Trudgen MET 22016)		P3	14	274587	6950540
Myrtaceae	Thryptomene	sp. Wandana (M.E. Trudgen MET 22016)		P3	1	274589	6950547
Myrtaceae	Thryptomene	sp. Wandana (M.E. Trudgen MET 22016)		P3	11	274596	6950534
Myrtaceae	Thryptomene	sp. Wandana (M.E. Trudgen MET 22016)		P3	6	274603	6950527
Myrtaceae	Thryptomene	sp. Wandana (M.E. Trudgen MET 22016)		P3	7	274609	6950517
Myrtaceae	Thryptomene	sp. Wandana (M.E. Trudgen MET 22016)		P3	15	274614	6950577
Myrtaceae	Thryptomene	sp. Wandana (M.E. Trudgen MET 22016)		P3	9	274622	6950511
Myrtaceae	Thryptomene	sp. Wandana (M.E. Trudgen MET 22016)		P3	11	274633	6950509



Family	Genus	Species	Common Name	Status	Plant Count	Easting	Northing
Myrtaceae	Thryptomene	sp. Wandana (M.E. Trudgen MET 22016)		P3	10	274641	6950505
Myrtaceae	Thryptomene	sp. Wandana (M.E. Trudgen MET 22016)		P3	7	274650	6950496
Myrtaceae	Thryptomene	sp. Wandana (M.E. Trudgen MET 22016)		P3	8	274658	6950494
Myrtaceae	Thryptomene	sp. Wandana (M.E. Trudgen MET 22016)		P3	16	274652	6950485
Myrtaceae	Thryptomene	sp. Wandana (M.E. Trudgen MET 22016)		P3	19	274643	6950491
Myrtaceae	Thryptomene	sp. Wandana (M.E. Trudgen MET 22016)		P3	9	274636	6950495
Myrtaceae	Thryptomene	sp. Wandana (M.E. Trudgen MET 22016)		P3	27	274627	6950501
Myrtaceae	Thryptomene	sp. Wandana (M.E. Trudgen MET 22016)		P3	13	274618	6950499
Myrtaceae	Thryptomene	sp. Wandana (M.E. Trudgen MET 22016)		P3	6	274609	6950505
Myrtaceae	Thryptomene	sp. Wandana (M.E. Trudgen MET 22016)		P3	22	274602	6950510
Myrtaceae	Thryptomene	sp. Wandana (M.E. Trudgen MET 22016)		P3	37	274595	6950515
Myrtaceae	Thryptomene	sp. Wandana (M.E. Trudgen MET 22016)		P3	20	274588	6950523
Myrtaceae	Thryptomene	sp. Wandana (M.E. Trudgen MET 22016)		P3	14	274578	6950523
Myrtaceae	Thryptomene	sp. Wandana (M.E. Trudgen MET 22016)		P3	12	274569	6950513
Myrtaceae	Thryptomene	sp. Wandana (M.E. Trudgen MET 22016)		P3	13	274556	6950536
Myrtaceae	Thryptomene	sp. Wandana (M.E. Trudgen MET 22016)		P3	11	274551	6950544
Myrtaceae	Thryptomene	sp. Wandana (M.E. Trudgen MET 22016)		P3	7	274546	6950550
Myrtaceae	Thryptomene	sp. Wandana (M.E. Trudgen MET 22016)		P3	12	274540	6950554
Myrtaceae	Thryptomene	sp. Wandana (M.E. Trudgen MET 22016)		P3	10	274530	6950558
Myrtaceae	Thryptomene	sp. Wandana (M.E. Trudgen MET 22016)		P3	25	274530	6950553
Myrtaceae	Thryptomene	sp. Wandana (M.E. Trudgen MET 22016)		P3	14	274541	6950546
Myrtaceae	Thryptomene	sp. Wandana (M.E. Trudgen MET 22016)		P3	28	274549	6950534



Family	Genus	Species	Common Name	Status	Plant Count	Easting	Northing
Myrtaceae	Thryptomene	sp. Wandana (M.E. Trudgen MET 22016)		P3	12	274556	6950528
Myrtaceae	Thryptomene	sp. Wandana (M.E. Trudgen MET 22016)		P3	30	274561	6950520
Myrtaceae	Thryptomene	sp. Wandana (M.E. Trudgen MET 22016)		P3	17	274574	6950518
Myrtaceae	Thryptomene	sp. Wandana (M.E. Trudgen MET 22016)		P3	18	274582	6950511
Myrtaceae	Thryptomene	sp. Wandana (M.E. Trudgen MET 22016)		P3	15	274597	6950500
Myrtaceae	Thryptomene	sp. Wandana (M.E. Trudgen MET 22016)		P3	11	274608	6950494
Myrtaceae	Thryptomene	sp. Wandana (M.E. Trudgen MET 22016)		P3	5	274615	6950492
Myrtaceae	Thryptomene	sp. Wandana (M.E. Trudgen MET 22016)		P3	15	274623	6950490
Myrtaceae	Thryptomene	sp. Wandana (M.E. Trudgen MET 22016)		P3	24	274631	6950487
Myrtaceae	Thryptomene	sp. Wandana (M.E. Trudgen MET 22016)		P3	23	274644	6950482
Myrtaceae	Thryptomene	sp. Wandana (M.E. Trudgen MET 22016)		P3	6	274655	6950476
Myrtaceae	Thryptomene	sp. Wandana (M.E. Trudgen MET 22016)		P3	18	274658	6950471
Myrtaceae	Thryptomene	sp. Wandana (M.E. Trudgen MET 22016)		P3	10	274646	6950463
Myrtaceae	Thryptomene	sp. Wandana (M.E. Trudgen MET 22016)		P3	10	274632	6950472
Myrtaceae	Thryptomene	sp. Wandana (M.E. Trudgen MET 22016)		P3	21	274618	6950475
Myrtaceae	Thryptomene	sp. Wandana (M.E. Trudgen MET 22016)		P3	17	274611	6950472
Myrtaceae	Thryptomene	sp. Wandana (M.E. Trudgen MET 22016)		P3	15	274597	6950479
Myrtaceae	Thryptomene	sp. Wandana (M.E. Trudgen MET 22016)		P3	10	274593	6950487
Myrtaceae	Thryptomene	sp. Wandana (M.E. Trudgen MET 22016)		P3	11	274585	6950493
Myrtaceae	Thryptomene	sp. Wandana (M.E. Trudgen MET 22016)		P3	8	274574	6950496
Myrtaceae	Thryptomene	sp. Wandana (M.E. Trudgen MET 22016)		P3	19	274562	6950501
Myrtaceae	Thryptomene	sp. Wandana (M.E. Trudgen MET 22016)		P3	7	274552	6950508



Family	Genus	Species	Common Name	Status	Plant Count	Easting	Northing
Myrtaceae	Thryptomene	sp. Wandana (M.E. Trudgen MET 22016)		P3	18	274543	6950514
Myrtaceae	Thryptomene	sp. Wandana (M.E. Trudgen MET 22016)		P3	10	274531	6950530
Myrtaceae	Thryptomene	sp. Wandana (M.E. Trudgen MET 22016)		P3	17	274530	6950542
Myrtaceae	Thryptomene	sp. Wandana (M.E. Trudgen MET 22016)		P3	9	274525	6950529
Myrtaceae	Thryptomene	sp. Wandana (M.E. Trudgen MET 22016)		P3	16	274532	6950524
Myrtaceae	Thryptomene	sp. Wandana (M.E. Trudgen MET 22016)		P3	9	274530	6950516
Myrtaceae	Thryptomene	sp. Wandana (M.E. Trudgen MET 22016)		P3	27	274541	6950510
Myrtaceae	Thryptomene	sp. Wandana (M.E. Trudgen MET 22016)		P3	11	274550	6950501
Myrtaceae	Thryptomene	sp. Wandana (M.E. Trudgen MET 22016)		P3	13	274558	6950493
Myrtaceae	Thryptomene	sp. Wandana (M.E. Trudgen MET 22016)		P3	15	274573	6950490
Myrtaceae	Thryptomene	sp. Wandana (M.E. Trudgen MET 22016)		P3	9	274574	6950489
Myrtaceae	Thryptomene	sp. Wandana (M.E. Trudgen MET 22016)		P3	46	274581	6950480
Myrtaceae	Thryptomene	sp. Wandana (M.E. Trudgen MET 22016)		P3	25	274587	6950474
Myrtaceae	Thryptomene	sp. Wandana (M.E. Trudgen MET 22016)		P3	24	274599	6950472
Myrtaceae	Thryptomene	sp. Wandana (M.E. Trudgen MET 22016)		P3	6	274611	6950469
Myrtaceae	Thryptomene	sp. Wandana (M.E. Trudgen MET 22016)		P3	6	274621	6950460
Myrtaceae	Thryptomene	sp. Wandana (M.E. Trudgen MET 22016)		P3	12	274629	6950458
Myrtaceae	Thryptomene	sp. Wandana (M.E. Trudgen MET 22016)		P3	8	274641	6950453
Myrtaceae	Thryptomene	sp. Wandana (M.E. Trudgen MET 22016)		P3	17	274656	6950453
Myrtaceae	Thryptomene	sp. Wandana (M.E. Trudgen MET 22016)		Р3	15	274668	6950458
Myrtaceae	Thryptomene	sp. Wandana (M.E. Trudgen MET 22016)		P3	23	274664	6950437
Myrtaceae	Thryptomene	sp. Wandana (M.E. Trudgen MET 22016)		P3	20	274649	6950435



Myrtaceae Thryptomene sp. Wandana (M.E. Trudgen MET 22016) P3 16 274634 Myrtaceae Thryptomene sp. Wandana (M.E. Trudgen MET 22016) P3 12 274624 Myrtaceae Thryptomene sp. Wandana (M.E. Trudgen MET 22016) P3 29 274605 Myrtaceae Thryptomene sp. Wandana (M.E. Trudgen MET 22016) P3 36 274595 Myrtaceae Thryptomene sp. Wandana (M.E. Trudgen MET 22016) P3 10 274584 Myrtaceae Thryptomene sp. Wandana (M.E. Trudgen MET 22016) P3 14 274568 Myrtaceae Thryptomene sp. Wandana (M.E. Trudgen MET 22016) P3 15 274557 Myrtaceae Thryptomene sp. Wandana (M.E. Trudgen MET 22016) P3 18 274562 Myrtaceae Thryptomene sp. Wandana (M.E. Trudgen MET 22016) P3 13 274538 Myrtaceae Thryptomene sp. Wandana (M.E. Trudgen MET 22016) P3 13 274528 Myrtaceae Thryptomene sp. Wandana (M.E. Trudgen MET 22016)<	
Myrtaceae Thryptomene sp. Wandana (M.E. Trudgen MET 22016) P3 29 274605 Myrtaceae Thryptomene sp. Wandana (M.E. Trudgen MET 22016) P3 36 274595 Myrtaceae Thryptomene sp. Wandana (M.E. Trudgen MET 22016) P3 10 274584 Myrtaceae Thryptomene sp. Wandana (M.E. Trudgen MET 22016) P3 14 274568 Myrtaceae Thryptomene sp. Wandana (M.E. Trudgen MET 22016) P3 17 274562 Myrtaceae Thryptomene sp. Wandana (M.E. Trudgen MET 22016) P3 15 274557 Myrtaceae Thryptomene sp. Wandana (M.E. Trudgen MET 22016) P3 18 274546 Myrtaceae Thryptomene sp. Wandana (M.E. Trudgen MET 22016) P3 13 274538 Myrtaceae Thryptomene sp. Wandana (M.E. Trudgen MET 22016) P3 11 274528 Myrtaceae Thryptomene sp. Wandana (M.E. Trudgen MET 22016) P3 7 274528 Myrtaceae Thryptomene sp. Wandana (M.E. Trudgen MET 22016) </td <td>6950437</td>	6950437
Myrtaceae Thryptomene sp. Wandana (M.E. Trudgen MET 22016) P3 36 274595 Myrtaceae Thryptomene sp. Wandana (M.E. Trudgen MET 22016) P3 10 274584 Myrtaceae Thryptomene sp. Wandana (M.E. Trudgen MET 22016) P3 14 274568 Myrtaceae Thryptomene sp. Wandana (M.E. Trudgen MET 22016) P3 17 274562 Myrtaceae Thryptomene sp. Wandana (M.E. Trudgen MET 22016) P3 15 274557 Myrtaceae Thryptomene sp. Wandana (M.E. Trudgen MET 22016) P3 13 274538 Myrtaceae Thryptomene sp. Wandana (M.E. Trudgen MET 22016) P3 13 274532 Myrtaceae Thryptomene sp. Wandana (M.E. Trudgen MET 22016) P3 11 274528 Myrtaceae Thryptomene sp. Wandana (M.E. Trudgen MET 22016) P3 7 274528 Myrtaceae Thryptomene sp. Wandana (M.E. Trudgen MET 22016) P3 7 274536 Myrtaceae Thryptomene sp. Wandana (M.E. Trudgen MET 22016) <td>6950439</td>	6950439
Myrtaceae Thryptomene sp. Wandana (M.E. Trudgen MET 22016) P3 10 274584 Myrtaceae Thryptomene sp. Wandana (M.E. Trudgen MET 22016) P3 14 274568 Myrtaceae Thryptomene sp. Wandana (M.E. Trudgen MET 22016) P3 17 274562 Myrtaceae Thryptomene sp. Wandana (M.E. Trudgen MET 22016) P3 15 274557 Myrtaceae Thryptomene sp. Wandana (M.E. Trudgen MET 22016) P3 18 274546 Myrtaceae Thryptomene sp. Wandana (M.E. Trudgen MET 22016) P3 13 274538 Myrtaceae Thryptomene sp. Wandana (M.E. Trudgen MET 22016) P3 11 274528 Myrtaceae Thryptomene sp. Wandana (M.E. Trudgen MET 22016) P3 7 274528 Myrtaceae Thryptomene sp. Wandana (M.E. Trudgen MET 22016) P3 7 274528 Myrtaceae Thryptomene sp. Wandana (M.E. Trudgen MET 22016) P3 7 274536 Myrtaceae Thryptomene sp. Wandana (M.E. Trudgen MET 22016) <td>6950444</td>	6950444
Myrtaceae Thryptomene sp. Wandana (M.E. Trudgen MET 22016) P3 14 274568 Myrtaceae Thryptomene sp. Wandana (M.E. Trudgen MET 22016) P3 17 274562 Myrtaceae Thryptomene sp. Wandana (M.E. Trudgen MET 22016) P3 15 274557 Myrtaceae Thryptomene sp. Wandana (M.E. Trudgen MET 22016) P3 18 274546 Myrtaceae Thryptomene sp. Wandana (M.E. Trudgen MET 22016) P3 13 274538 Myrtaceae Thryptomene sp. Wandana (M.E. Trudgen MET 22016) P3 11 274528 Myrtaceae Thryptomene sp. Wandana (M.E. Trudgen MET 22016) P3 7 274528 Myrtaceae Thryptomene sp. Wandana (M.E. Trudgen MET 22016) P3 7 274528 Myrtaceae Thryptomene sp. Wandana (M.E. Trudgen MET 22016) P3 7 274536 Myrtaceae Thryptomene sp. Wandana (M.E. Trudgen MET 22016) P3 3 274549 Myrtaceae Thryptomene sp. Wandana (M.E. Trudgen MET 22016)	6950454
Myrtaceae Thryptomene sp. Wandana (M.E. Trudgen MET 22016) P3 17 274562 Myrtaceae Thryptomene sp. Wandana (M.E. Trudgen MET 22016) P3 15 274557 Myrtaceae Thryptomene sp. Wandana (M.E. Trudgen MET 22016) P3 18 274546 Myrtaceae Thryptomene sp. Wandana (M.E. Trudgen MET 22016) P3 13 274538 Myrtaceae Thryptomene sp. Wandana (M.E. Trudgen MET 22016) P3 11 274528 Myrtaceae Thryptomene sp. Wandana (M.E. Trudgen MET 22016) P3 7 274528 Myrtaceae Thryptomene sp. Wandana (M.E. Trudgen MET 22016) P3 3 274527 Myrtaceae Thryptomene sp. Wandana (M.E. Trudgen MET 22016) P3 7 274536 Myrtaceae Thryptomene sp. Wandana (M.E. Trudgen MET 22016) P3 3 274549 Myrtaceae Thryptomene sp. Wandana (M.E. Trudgen MET 22016) P3 7 274557 Myrtaceae Thryptomene sp. Wandana (M.E. Trudgen MET 22016)	6950457
Myrtaceae Thryptomene sp. Wandana (M.E. Trudgen MET 22016) P3 15 274557 Myrtaceae Thryptomene sp. Wandana (M.E. Trudgen MET 22016) P3 18 274546 Myrtaceae Thryptomene sp. Wandana (M.E. Trudgen MET 22016) P3 13 274538 Myrtaceae Thryptomene sp. Wandana (M.E. Trudgen MET 22016) P3 13 274528 Myrtaceae Thryptomene sp. Wandana (M.E. Trudgen MET 22016) P3 11 274528 Myrtaceae Thryptomene sp. Wandana (M.E. Trudgen MET 22016) P3 7 274528 Myrtaceae Thryptomene sp. Wandana (M.E. Trudgen MET 22016) P3 3 274527 Myrtaceae Thryptomene sp. Wandana (M.E. Trudgen MET 22016) P3 7 274536 Myrtaceae Thryptomene sp. Wandana (M.E. Trudgen MET 22016) P3 7 274557 Myrtaceae Thryptomene sp. Wandana (M.E. Trudgen MET 22016) P3 7 274557 Myrtaceae Thryptomene sp. Wandana (M.E. Trudgen MET 22016)	6950465
Myrtaceae Thryptomene sp. Wandana (M.E. Trudgen MET 22016) P3 18 274546 Myrtaceae Thryptomene sp. Wandana (M.E. Trudgen MET 22016) P3 13 274538 Myrtaceae Thryptomene sp. Wandana (M.E. Trudgen MET 22016) P3 13 274532 Myrtaceae Thryptomene sp. Wandana (M.E. Trudgen MET 22016) P3 11 274528 Myrtaceae Thryptomene sp. Wandana (M.E. Trudgen MET 22016) P3 7 274528 Myrtaceae Thryptomene sp. Wandana (M.E. Trudgen MET 22016) P3 3 274527 Myrtaceae Thryptomene sp. Wandana (M.E. Trudgen MET 22016) P3 7 274536 Myrtaceae Thryptomene sp. Wandana (M.E. Trudgen MET 22016) P3 3 274549 Myrtaceae Thryptomene sp. Wandana (M.E. Trudgen MET 22016) P3 7 274557 Myrtaceae Thryptomene sp. Wandana (M.E. Trudgen MET 22016) P3 7 274557 Myrtaceae Thryptomene sp. Wandana (M.E. Trudgen MET 22016)	6950476
Myrtaceae Thryptomene sp. Wandana (M.E. Trudgen MET 22016) P3 13 274538 Myrtaceae Thryptomene sp. Wandana (M.E. Trudgen MET 22016) P3 13 274532 Myrtaceae Thryptomene sp. Wandana (M.E. Trudgen MET 22016) P3 11 274528 Myrtaceae Thryptomene sp. Wandana (M.E. Trudgen MET 22016) P3 7 274528 Myrtaceae Thryptomene sp. Wandana (M.E. Trudgen MET 22016) P3 3 274527 Myrtaceae Thryptomene sp. Wandana (M.E. Trudgen MET 22016) P3 7 274536 Myrtaceae Thryptomene sp. Wandana (M.E. Trudgen MET 22016) P3 3 274549 Myrtaceae Thryptomene sp. Wandana (M.E. Trudgen MET 22016) P3 7 274557 Myrtaceae Thryptomene sp. Wandana (M.E. Trudgen MET 22016) P3 7 274557 Myrtaceae Thryptomene sp. Wandana (M.E. Trudgen MET 22016) P3 16 274568	6950481
Myrtaceae Thryptomene sp. Wandana (M.E. Trudgen MET 22016) P3 13 274532 Myrtaceae Thryptomene sp. Wandana (M.E. Trudgen MET 22016) P3 11 274528 Myrtaceae Thryptomene sp. Wandana (M.E. Trudgen MET 22016) P3 7 274528 Myrtaceae Thryptomene sp. Wandana (M.E. Trudgen MET 22016) P3 3 274527 Myrtaceae Thryptomene sp. Wandana (M.E. Trudgen MET 22016) P3 7 274536 Myrtaceae Thryptomene sp. Wandana (M.E. Trudgen MET 22016) P3 3 274549 Myrtaceae Thryptomene sp. Wandana (M.E. Trudgen MET 22016) P3 7 274557 Myrtaceae Thryptomene sp. Wandana (M.E. Trudgen MET 22016) P3 7 274557 Myrtaceae Thryptomene sp. Wandana (M.E. Trudgen MET 22016) P3 16 274568	6950486
Myrtaceae Thryptomene sp. Wandana (M.E. Trudgen MET 22016) P3 11 274528 Myrtaceae Thryptomene sp. Wandana (M.E. Trudgen MET 22016) P3 7 274528 Myrtaceae Thryptomene sp. Wandana (M.E. Trudgen MET 22016) P3 3 274527 Myrtaceae Thryptomene sp. Wandana (M.E. Trudgen MET 22016) P3 7 274536 Myrtaceae Thryptomene sp. Wandana (M.E. Trudgen MET 22016) P3 3 274549 Myrtaceae Thryptomene sp. Wandana (M.E. Trudgen MET 22016) P3 7 274557 Myrtaceae Thryptomene sp. Wandana (M.E. Trudgen MET 22016) P3 16 274568	6950489
Myrtaceae Thryptomene sp. Wandana (M.E. Trudgen MET 22016) P3 7 274528 Myrtaceae Thryptomene sp. Wandana (M.E. Trudgen MET 22016) P3 3 274527 Myrtaceae Thryptomene sp. Wandana (M.E. Trudgen MET 22016) P3 7 274536 Myrtaceae Thryptomene sp. Wandana (M.E. Trudgen MET 22016) P3 38 274549 Myrtaceae Thryptomene sp. Wandana (M.E. Trudgen MET 22016) P3 7 274557 Myrtaceae Thryptomene sp. Wandana (M.E. Trudgen MET 22016) P3 16 274568	6950497
Myrtaceae Thryptomene sp. Wandana (M.E. Trudgen MET 22016) P3 3 274527 Myrtaceae Thryptomene sp. Wandana (M.E. Trudgen MET 22016) P3 7 274536 Myrtaceae Thryptomene sp. Wandana (M.E. Trudgen MET 22016) P3 38 274549 Myrtaceae Thryptomene sp. Wandana (M.E. Trudgen MET 22016) P3 7 274557 Myrtaceae Thryptomene sp. Wandana (M.E. Trudgen MET 22016) P3 16 274568	6950507
Myrtaceae Thryptomene sp. Wandana (M.E. Trudgen MET 22016) P3 7 274536 Myrtaceae Thryptomene sp. Wandana (M.E. Trudgen MET 22016) P3 38 274549 Myrtaceae Thryptomene sp. Wandana (M.E. Trudgen MET 22016) P3 7 274557 Myrtaceae Thryptomene sp. Wandana (M.E. Trudgen MET 22016) P3 16 274568	69540497
MyrtaceaeThryptomenesp. Wandana (M.E. Trudgen MET 22016)P338274549MyrtaceaeThryptomenesp. Wandana (M.E. Trudgen MET 22016)P37274557MyrtaceaeThryptomenesp. Wandana (M.E. Trudgen MET 22016)P316274568	6950490
MyrtaceaeThryptomenesp. Wandana (M.E. Trudgen MET 22016)P37274557MyrtaceaeThryptomenesp. Wandana (M.E. Trudgen MET 22016)P316274568	6950481
Myrtaceae Thryptomene sp. Wandana (M.E. Trudgen MET 22016) P3 16 274568	6950472
	6950460
Myrtaceae Thryptomene sp. Wandana (M.E. Trudgen MET 22016) P3 17 274580	6950450
	6950455
Myrtaceae Thryptomene sp. Wandana (M.E. Trudgen MET 22016) P3 13 274587	6950443
Myrtaceae Thryptomene sp. Wandana (M.E. Trudgen MET 22016) P3 16 274599	6950434
Myrtaceae Thryptomene sp. Wandana (M.E. Trudgen MET 22016) P3 21 274620	6950428



Family	Genus	Species	Common Name	Status	Plant Count	Easting	Northing
Myrtaceae	Thryptomene	sp. Wandana (M.E. Trudgen MET 22016)		P3	13	274628	6950421
Myrtaceae	Thryptomene	sp. Wandana (M.E. Trudgen MET 22016)		P3	8	274640	6950427
Myrtaceae	Thryptomene	sp. Wandana (M.E. Trudgen MET 22016)		Р3	12	274651	6950417
Myrtaceae	Thryptomene	sp. Wandana (M.E. Trudgen MET 22016)		Р3	16	274662	6950411
Myrtaceae	Thryptomene	sp. Wandana (M.E. Trudgen MET 22016)		Р3	12	274657	6950401
Myrtaceae	Thryptomene	sp. Wandana (M.E. Trudgen MET 22016)		Р3	8	274643	6950405
Myrtaceae	Thryptomene	sp. Wandana (M.E. Trudgen MET 22016)		P3	21	274632	6950409
Myrtaceae	Thryptomene	sp. Wandana (M.E. Trudgen MET 22016)		P3	12	274622	6950406
Myrtaceae	Thryptomene	sp. Wandana (M.E. Trudgen MET 22016)		P3	15	274608	6950415
Myrtaceae	Thryptomene	sp. Wandana (M.E. Trudgen MET 22016)		P3	29	274596	6950424
Myrtaceae	Thryptomene	sp. Wandana (M.E. Trudgen MET 22016)		P3	17	274582	6950425
Myrtaceae	Thryptomene	sp. Wandana (M.E. Trudgen MET 22016)		P3	22	274567	6950436
Myrtaceae	Thryptomene	sp. Wandana (M.E. Trudgen MET 22016)		P3	18	274555	6950443
Myrtaceae	Thryptomene	sp. Wandana (M.E. Trudgen MET 22016)		P3	6	274545	6950455
Myrtaceae	Thryptomene	sp. Wandana (M.E. Trudgen MET 22016)		P3	8	274538	6950466
Myrtaceae	Thryptomene	sp. Wandana (M.E. Trudgen MET 22016)		P3	17	274527	6950471
Myrtaceae	Thryptomene	sp. Wandana (M.E. Trudgen MET 22016)		P3	18	274523	6950458
Myrtaceae	Thryptomene	sp. Wandana (M.E. Trudgen MET 22016)		P3	13	274521	6950449
Myrtaceae	Thryptomene	sp. Wandana (M.E. Trudgen MET 22016)		P3	14	274537	6950449
Myrtaceae	Thryptomene	sp. Wandana (M.E. Trudgen MET 22016)		P3	24	274545	6950443
Myrtaceae	Thryptomene	sp. Wandana (M.E. Trudgen MET 22016)		P3	21	274563	6950419
Myrtaceae	Thryptomene	sp. Wandana (M.E. Trudgen MET 22016)		P3	18	274590	6950413
*							-



Family	Genus	Species	Common Name	Status	Plant Count	Easting	Northing
Myrtaceae	Thryptomene	sp. Wandana (M.E. Trudgen MET 22016)		P3	7	274603	6950403
Myrtaceae	Thryptomene	sp. Wandana (M.E. Trudgen MET 22016)		P3	12	274615	6950396
Myrtaceae	Thryptomene	sp. Wandana (M.E. Trudgen MET 22016)		P3	12	274623	6950390
Myrtaceae	Thryptomene	sp. Wandana (M.E. Trudgen MET 22016)		P3	12	274641	6950392
Myrtaceae	Thryptomene	sp. Wandana (M.E. Trudgen MET 22016)		P3	9	274653	6950395
Myrtaceae	Thryptomene	sp. Wandana (M.E. Trudgen MET 22016)		P3	19	274658	6950390
Myrtaceae	Thryptomene	sp. Wandana (M.E. Trudgen MET 22016)		P3	8	274666	6950387
Myrtaceae	Thryptomene	sp. Wandana (M.E. Trudgen MET 22016)		P3	17	274661	6950382
Myrtaceae	Thryptomene	sp. Wandana (M.E. Trudgen MET 22016)		P3	25	274672	6950378
Myrtaceae	Thryptomene	sp. Wandana (M.E. Trudgen MET 22016)		P3	23	274668	6950380
Myrtaceae	Thryptomene	sp. Wandana (M.E. Trudgen MET 22016)		P3	33	274663	6950378
Myrtaceae	Thryptomene	sp. Wandana (M.E. Trudgen MET 22016)		P3	20	274653	6950374
Myrtaceae	Thryptomene	sp. Wandana (M.E. Trudgen MET 22016)		P3	31	274638	6950378
Myrtaceae	Thryptomene	sp. Wandana (M.E. Trudgen MET 22016)		P3	7	274622	6950377
Myrtaceae	Thryptomene	sp. Wandana (M.E. Trudgen MET 22016)		P3	8	274611	6950385
Myrtaceae	Thryptomene	sp. Wandana (M.E. Trudgen MET 22016)		P3	6	274607	6950377
Myrtaceae	Thryptomene	sp. Wandana (M.E. Trudgen MET 22016)		P3	11	274600	6950388
Myrtaceae	Thryptomene	sp. Wandana (M.E. Trudgen MET 22016)		P3	15	274592	6950393
Myrtaceae	Thryptomene	sp. Wandana (M.E. Trudgen MET 22016)		P3	17	274576	6950399
Myrtaceae	Thryptomene	sp. Wandana (M.E. Trudgen MET 22016)		P3	14	274562	6950405
Myrtaceae	Thryptomene	sp. Wandana (M.E. Trudgen MET 22016)		P3	9	274549	6950412
Myrtaceae	Thryptomene	sp. Wandana (M.E. Trudgen MET 22016)		P3	12	274540	6950427
*							-



Family	Genus	Species	Common Name	Status	Plant Count	Easting	Northing
Myrtaceae	Thryptomene	sp. Wandana (M.E. Trudgen MET 22016)		P3	18	274532	6950434
Myrtaceae	Thryptomene	sp. Wandana (M.E. Trudgen MET 22016)		P3	21	274521	6950437
Myrtaceae	Thryptomene	sp. Wandana (M.E. Trudgen MET 22016)		P3	15	274524	6950425
Myrtaceae	Thryptomene	sp. Wandana (M.E. Trudgen MET 22016)		P3	35	274523	6950414
Myrtaceae	Thryptomene	sp. Wandana (M.E. Trudgen MET 22016)		P3	17	274520	6950401
Myrtaceae	Thryptomene	sp. Wandana (M.E. Trudgen MET 22016)		P3	7	274518	6950391
Myrtaceae	Thryptomene	sp. Wandana (M.E. Trudgen MET 22016)		P3	10	274531	6950384
Myrtaceae	Thryptomene	sp. Wandana (M.E. Trudgen MET 22016)		P3	29	274529	6950398
Myrtaceae	Thryptomene	sp. Wandana (M.E. Trudgen MET 22016)		P3	26	274536	6950408
Myrtaceae	Thryptomene	sp. Wandana (M.E. Trudgen MET 22016)		P3	11	274545	6950398
Myrtaceae	Thryptomene	sp. Wandana (M.E. Trudgen MET 22016)		P3	14	274554	6950389
Myrtaceae	Thryptomene	sp. Wandana (M.E. Trudgen MET 22016)		P3	9	274569	6950390
Myrtaceae	Thryptomene	sp. Wandana (M.E. Trudgen MET 22016)		P3	8	274581	6950390
Myrtaceae	Thryptomene	sp. Wandana (M.E. Trudgen MET 22016)		P3	1	274595	6950379
Myrtaceae	Thryptomene	sp. Wandana (M.E. Trudgen MET 22016)		P3	10	274642	6950370
Myrtaceae	Thryptomene	sp. Wandana (M.E. Trudgen MET 22016)		P3	29	274529	6950398
Myrtaceae	Thryptomene	sp. Wandana (M.E. Trudgen MET 22016)		P3	26	274536	6950408
Myrtaceae	Thryptomene	sp. Wandana (M.E. Trudgen MET 22016)		P3	11	274545	6950398
Myrtaceae	Thryptomene	sp. Wandana (M.E. Trudgen MET 22016)		P3	14	274554	6950389
Myrtaceae	Thryptomene	sp. Wandana (M.E. Trudgen MET 22016)		P3	9	274569	6950390
Myrtaceae	Thryptomene	sp. Wandana (M.E. Trudgen MET 22016)		P3	8	274581	6950390
Myrtaceae	Thryptomene	sp. Wandana (M.E. Trudgen MET 22016)		P3	1	274595	6950379



Family	Genus	Species	Common Name	Status	Plant Count	Easting	Northing
Myrtaceae	Thryptomene	sp. Wandana (M.E. Trudgen MET 22016)	16)		10	274642	6950370
Myrtaceae	Thryptomene	sp. Wandana (M.E. Trudgen MET 22016)		P3	15	274796	6950359
Myrtaceae	Thryptomene	sp. Wandana (M.E. Trudgen MET 22016)		P3	17	274756	6950356
Myrtaceae	Thryptomene	sp. Wandana (M.E. Trudgen MET 22016)		P3	43	274755	6950370
Myrtaceae	Thryptomene	sp. Wandana (M.E. Trudgen MET 22016)		P3	18	274755	6950387
Myrtaceae	Thryptomene	sp. Wandana (M.E. Trudgen MET 22016)		P3	21	274761	6950397
Myrtaceae	Thryptomene	sp. Wandana (M.E. Trudgen MET 22016)		P3	17	274763	6950410
Myrtaceae	Thryptomene	sp. Wandana (M.E. Trudgen MET 22016)		P3	25	274766	6950425
Myrtaceae	Thryptomene	sp. Wandana (M.E. Trudgen MET 22016)		P3	13	274767	6950436
Myrtaceae	Thryptomene	sp. Wandana (M.E. Trudgen MET 22016)		P3	37	274753	6950438
Myrtaceae	Thryptomene	sp. Wandana (M.E. Trudgen MET 22016)		P3	15	274751	6950424
Myrtaceae	Thryptomene	sp. Wandana (M.E. Trudgen MET 22016)		P3	46	274752	6950414
Myrtaceae	Thryptomene	sp. Wandana (M.E. Trudgen MET 22016)		P3	28	274752	6950403
Myrtaceae	Thryptomene	sp. Wandana (M.E. Trudgen MET 22016)		P3	20	274750	6950393
Myrtaceae	Thryptomene	sp. Wandana (M.E. Trudgen MET 22016)		P3	20	274749	6950382
Myrtaceae	Thryptomene	sp. Wandana (M.E. Trudgen MET 22016)		P3	28	274749	6950372
Myrtaceae	Thryptomene	sp. Wandana (M.E. Trudgen MET 22016)		P3	24	274756	6950343
Myrtaceae	Thryptomene	sp. Wandana (M.E. Trudgen MET 22016)		P3	21	274754	6950330
Myrtaceae	Thryptomene	sp. Wandana (M.E. Trudgen MET 22016)		P3	15	274451	6950315
Myrtaceae	Thryptomene	sp. Wandana (M.E. Trudgen MET 22016)		P3	18	274752	6950301
Myrtaceae	Thryptomene	sp. Wandana (M.E. Trudgen MET 22016)		P3	14	274752	6950292
Myrtaceae	Thryptomene	sp. Wandana (M.E. Trudgen MET 22016)		P3	7	274752	6950285



Family	Genus	Species	Common Name	Status	Plant Count	Easting	Northing
Myrtaceae	Thryptomene	sp. Wandana (M.E. Trudgen MET 22016)	Г 22016)		22	274741	6950283
Myrtaceae	Thryptomene	sp. Wandana (M.E. Trudgen MET 22016)		P3	25	274737	6950299
Myrtaceae	Thryptomene	sp. Wandana (M.E. Trudgen MET 22016)		P3	14	274741	6950314
Myrtaceae	Thryptomene	sp. Wandana (M.E. Trudgen MET 22016)		P3	31	274742	6950327
Myrtaceae	Thryptomene	sp. Wandana (M.E. Trudgen MET 22016)		P3	27	274739	6950338
Myrtaceae	Thryptomene	sp. Wandana (M.E. Trudgen MET 22016)		P3	29	274736	6950348
Myrtaceae	Thryptomene	sp. Wandana (M.E. Trudgen MET 22016)		P3	24	274737	6950368
Myrtaceae	Thryptomene	sp. Wandana (M.E. Trudgen MET 22016)		P3	25	274739	6950382
Myrtaceae	Thryptomene	sp. Wandana (M.E. Trudgen MET 22016)		P3	17	274738	6950393
Myrtaceae	Thryptomene	sp. Wandana (M.E. Trudgen MET 22016)		P3	27	274739	6950407
Myrtaceae	Thryptomene	sp. Wandana (M.E. Trudgen MET 22016)		P3	20	274733	6950424
Myrtaceae	Thryptomene	sp. Wandana (M.E. Trudgen MET 22016)		P3	33	274732	6950434
Myrtaceae	Thryptomene	sp. Wandana (M.E. Trudgen MET 22016)		P3	27	274733	6950443
Myrtaceae	Thryptomene	sp. Wandana (M.E. Trudgen MET 22016)		P3	38	274719	6950438
Myrtaceae	Thryptomene	sp. Wandana (M.E. Trudgen MET 22016)		P3	32	274721	6950428
Myrtaceae	Thryptomene	sp. Wandana (M.E. Trudgen MET 22016)		P3	33	274724	6950413
Myrtaceae	Thryptomene	sp. Wandana (M.E. Trudgen MET 22016)		P3	26	274730	6950402
Myrtaceae	Thryptomene	sp. Wandana (M.E. Trudgen MET 22016)		P3	20	274731	6950388
Myrtaceae	Thryptomene	sp. Wandana (M.E. Trudgen MET 22016)		P3	27	274734	6950379
Myrtaceae	Thryptomene	sp. Wandana (M.E. Trudgen MET 22016)		P3	36	274726	6950370
Myrtaceae	Thryptomene	sp. Wandana (M.E. Trudgen MET 22016)		P3	15	274736	6950357
Myrtaceae	Thryptomene	sp. Wandana (M.E. Trudgen MET 22016)		P3	20	274725	6950348



Family	Genus	Species	Common Name	Status	Plant Count	Easting	Northing
Myrtaceae	Thryptomene	sp. Wandana (M.E. Trudgen MET 22016)	6)		29	274719	6950336
Myrtaceae	Thryptomene	sp. Wandana (M.E. Trudgen MET 22016)		P3	21	274716	6950325
Myrtaceae	Thryptomene	sp. Wandana (M.E. Trudgen MET 22016)		P3	24	274723	6950313
Myrtaceae	Thryptomene	sp. Wandana (M.E. Trudgen MET 22016)		P3	24	274727	6950295
Myrtaceae	Thryptomene	sp. Wandana (M.E. Trudgen MET 22016)		P3	17	274724	6950280
Myrtaceae	Thryptomene	sp. Wandana (M.E. Trudgen MET 22016)		P3	21	274719	6950269
Myrtaceae	Thryptomene	sp. Wandana (M.E. Trudgen MET 22016)		P3	15	274701	6950272
Myrtaceae	Thryptomene	sp. Wandana (M.E. Trudgen MET 22016)		P3	30	274702	6950286
Myrtaceae	Thryptomene	sp. Wandana (M.E. Trudgen MET 22016)		P3	22	274706	6950306
Myrtaceae	Thryptomene	sp. Wandana (M.E. Trudgen MET 22016)		P3	10	274704	6950321
Myrtaceae	Thryptomene	sp. Wandana (M.E. Trudgen MET 22016)		P3	19	274704	6950335
Myrtaceae	Thryptomene	sp. Wandana (M.E. Trudgen MET 22016)		P3	15	274708	6950368
Myrtaceae	Thryptomene	sp. Wandana (M.E. Trudgen MET 22016)		P3	10	274713	6950360
Myrtaceae	Thryptomene	sp. Wandana (M.E. Trudgen MET 22016)		P3	25	274710	6950371
Myrtaceae	Thryptomene	sp. Wandana (M.E. Trudgen MET 22016)		P3	19	274716	6950385
Myrtaceae	Thryptomene	sp. Wandana (M.E. Trudgen MET 22016)		P3	29	274715	6950397
Myrtaceae	Thryptomene	sp. Wandana (M.E. Trudgen MET 22016)		P3	22	274711	6950409
Myrtaceae	Thryptomene	sp. Wandana (M.E. Trudgen MET 22016)		P3	28	274709	6950423
Myrtaceae	Thryptomene	sp. Wandana (M.E. Trudgen MET 22016)		P3	25	274707	6950432
Myrtaceae	Thryptomene	sp. Wandana (M.E. Trudgen MET 22016)		P3	41	274708	6950447
Myrtaceae	Thryptomene	sp. Wandana (M.E. Trudgen MET 22016)		P3	6	274688	6950450
Myrtaceae	Thryptomene	sp. Wandana (M.E. Trudgen MET 22016)		P3	14	274691	6950430
-							



Family	Genus	Species	Common Name	Status	Plant Count	Easting	Northing
Myrtaceae	Thryptomene	sp. Wandana (M.E. Trudgen MET 22016)		P3	18	274687	6950416
Myrtaceae	Thryptomene	sp. Wandana (M.E. Trudgen MET 22016)		P3	26	274490	6950404
Myrtaceae	Thryptomene	sp. Wandana (M.E. Trudgen MET 22016)		P3	36	274695	6950392
Myrtaceae	Thryptomene	sp. Wandana (M.E. Trudgen MET 22016)		P3	45	274698	6950379
Myrtaceae	Thryptomene	sp. Wandana (M.E. Trudgen MET 22016)		P3	17	274698	6950366
Myrtaceae	Thryptomene	sp. Wandana (M.E. Trudgen MET 22016)		P3	22	274694	6950352
Myrtaceae	Thryptomene	sp. Wandana (M.E. Trudgen MET 22016)		P3	23	274696	6950343
Myrtaceae	Thryptomene	sp. Wandana (M.E. Trudgen MET 22016)		P3	45	274691	6950320
Myrtaceae	Thryptomene	sp. Wandana (M.E. Trudgen MET 22016)		P3	23	274696	6950314
Myrtaceae	Thryptomene	sp. Wandana (M.E. Trudgen MET 22016)		P3	43	274690	6950299
Myrtaceae	Thryptomene	sp. Wandana (M.E. Trudgen MET 22016)		P3	21	274690	6950288
Myrtaceae	Thryptomene	sp. Wandana (M.E. Trudgen MET 22016)		P3	32	274687	6950275
Myrtaceae	Thryptomene	sp. Wandana (M.E. Trudgen MET 22016)		P3	39	274670	6950267
Myrtaceae	Thryptomene	sp. Wandana (M.E. Trudgen MET 22016)		P3	30	274670	6950284
Myrtaceae	Thryptomene	sp. Wandana (M.E. Trudgen MET 22016)		P3	21	274672	6950294
Myrtaceae	Thryptomene	sp. Wandana (M.E. Trudgen MET 22016)		P3	17	274668	6950310
Myrtaceae	Thryptomene	sp. Wandana (M.E. Trudgen MET 22016)		P3	22	274672	6950324
Myrtaceae	Thryptomene	sp. Wandana (M.E. Trudgen MET 22016)		P3	24	274677	6950340
Myrtaceae	Thryptomene	sp. Wandana (M.E. Trudgen MET 22016)		P3	37	274678	6950351
Myrtaceae	Thryptomene	sp. Wandana (M.E. Trudgen MET 22016)		P3	18	274675	6950363
Myrtaceae	Thryptomene	sp. Wandana (M.E. Trudgen MET 22016)		P3	28	274672	6950373
Myrtaceae	Thryptomene	sp. Wandana (M.E. Trudgen MET 22016)		P3	15	274661	6950361



Family	Genus	Species	Common Name	Status	Plant Count	Easting	Northing
Myrtaceae	Thryptomene	sp. Wandana (M.E. Trudgen MET 22016)	016)		16	274663	6950355
Myrtaceae	Thryptomene	sp. Wandana (M.E. Trudgen MET 22016)		P3	16	274660	6950349
Myrtaceae	Thryptomene	sp. Wandana (M.E. Trudgen MET 22016)		P3	26	274658	6950338
Myrtaceae	Thryptomene	sp. Wandana (M.E. Trudgen MET 22016)		P3	14	274658	6950322
Myrtaceae	Thryptomene	sp. Wandana (M.E. Trudgen MET 22016)		P3	24	274651	6950318
Myrtaceae	Thryptomene	sp. Wandana (M.E. Trudgen MET 22016)		P3	24	274654	6950306
Myrtaceae	Thryptomene	sp. Wandana (M.E. Trudgen MET 22016)		P3	16	274656	6950297
Myrtaceae	Thryptomene	sp. Wandana (M.E. Trudgen MET 22016)		P3	10	274659	6950288
Myrtaceae	Thryptomene	sp. Wandana (M.E. Trudgen MET 22016)		P3	10	274656	6950276
Myrtaceae	Thryptomene	sp. Wandana (M.E. Trudgen MET 22016)		P3	20	274657	6950263
Myrtaceae	Thryptomene	sp. Wandana (M.E. Trudgen MET 22016)		P3	24	274657	6950251
Myrtaceae	Thryptomene	sp. Wandana (M.E. Trudgen MET 22016)		P3	10	274642	6950254
Myrtaceae	Thryptomene	sp. Wandana (M.E. Trudgen MET 22016)		P3	26	274642	6950266
Myrtaceae	Thryptomene	sp. Wandana (M.E. Trudgen MET 22016)		P3	15	274641	6950282
Myrtaceae	Thryptomene	sp. Wandana (M.E. Trudgen MET 22016)		P3	20	274642	6950296
Myrtaceae	Thryptomene	sp. Wandana (M.E. Trudgen MET 22016)		P3	19	274646	6950306
Myrtaceae	Thryptomene	sp. Wandana (M.E. Trudgen MET 22016)		P3	12	274643	6950312
Myrtaceae	Thryptomene	sp. Wandana (M.E. Trudgen MET 22016)		P3	6	274649	6950320
Myrtaceae	Thryptomene	sp. Wandana (M.E. Trudgen MET 22016)		P3	15	274647	6950330
Myrtaceae	Thryptomene	sp. Wandana (M.E. Trudgen MET 22016)		P3	8	274648	6950342
Myrtaceae	Thryptomene	sp. Wandana (M.E. Trudgen MET 22016)		P3	26	274651	6950354
Myrtaceae	Thryptomene	sp. Wandana (M.E. Trudgen MET 22016)		P3	12	274648	6950370



Family	Genus	Species	Common Name		Plant Count	Easting	Northing
Myrtaceae	Thryptomene	sp. Wandana (M.E. Trudgen MET 22016)	6)		5	274632	6950364
Myrtaceae	Thryptomene	sp. Wandana (M.E. Trudgen MET 22016)		P3	5	274637	6950356
Myrtaceae	Thryptomene	sp. Wandana (M.E. Trudgen MET 22016)		P3	6	274639	6950343
Myrtaceae	Thryptomene	sp. Wandana (M.E. Trudgen MET 22016)		P3	4	274639	6950330
Myrtaceae	Thryptomene	sp. Wandana (M.E. Trudgen MET 22016)		P3	5	274639	6950316
Myrtaceae	Thryptomene	sp. Wandana (M.E. Trudgen MET 22016)		P3	12	274633	6956307
Myrtaceae	Thryptomene	sp. Wandana (M.E. Trudgen MET 22016)		P3	5	274628	6950295
Myrtaceae	Thryptomene	sp. Wandana (M.E. Trudgen MET 22016)		P3	13	274627	6950280
Myrtaceae	Thryptomene	sp. Wandana (M.E. Trudgen MET 22016)		P3	35	274619	6950265
Myrtaceae	Thryptomene	sp. Wandana (M.E. Trudgen MET 22016)		P3	37	274622	6950250
Myrtaceae	Thryptomene	sp. Wandana (M.E. Trudgen MET 22016)		P3	10	274597	6950249
Myrtaceae	Thryptomene	sp. Wandana (M.E. Trudgen MET 22016)		P3	8	274601	6950267
Myrtaceae	Thryptomene	sp. Wandana (M.E. Trudgen MET 22016)		P3	3	274605	6950282
Myrtaceae	Thryptomene	sp. Wandana (M.E. Trudgen MET 22016)		P3	9	274603	6950296
Myrtaceae	Thryptomene	sp. Wandana (M.E. Trudgen MET 22016)		P3	2	274603	6950307
Myrtaceae	Thryptomene	sp. Wandana (M.E. Trudgen MET 22016)		P3	17	274610	6950316
Myrtaceae	Thryptomene	sp. Wandana (M.E. Trudgen MET 22016)		P3	14	274616	6950330
Myrtaceae	Thryptomene	sp. Wandana (M.E. Trudgen MET 22016)		P3	18	274630	6950339
Myrtaceae	Thryptomene	sp. Wandana (M.E. Trudgen MET 22016)		P3	1	274636	6950338
Myrtaceae	Thryptomene	sp. Wandana (M.E. Trudgen MET 22016)		P3	11	274627	6950353
Myrtaceae	Thryptomene	sp. Wandana (M.E. Trudgen MET 22016)		P3	6	274618	6950359
Myrtaceae	Thryptomene	sp. Wandana (M.E. Trudgen MET 22016)		P3	4	274617	6950370
							-



Family	Genus	Species	Common Name	Status	Plant Count	Easting	Northing
Myrtaceae	Thryptomene	sp. Wandana (M.E. Trudgen MET 22016)	2016)		13	274607	6950367
Myrtaceae	Thryptomene	sp. Wandana (M.E. Trudgen MET 22016)		P3	11	274602	6950350
Myrtaceae	Thryptomene	sp. Wandana (M.E. Trudgen MET 22016)		P3	3	274600	6950334
Myrtaceae	Thryptomene	sp. Wandana (M.E. Trudgen MET 22016)		P3	5	274589	6950336
Myrtaceae	Thryptomene	sp. Wandana (M.E. Trudgen MET 22016)		P3	7	274595	6950321
Myrtaceae	Thryptomene	sp. Wandana (M.E. Trudgen MET 22016)		P3	10	274591	6950313
Myrtaceae	Thryptomene	sp. Wandana (M.E. Trudgen MET 22016)		P3	11	274583	6950302
Myrtaceae	Thryptomene	sp. Wandana (M.E. Trudgen MET 22016)		P3	17	274575	6950292
Myrtaceae	Thryptomene	sp. Wandana (M.E. Trudgen MET 22016)		P3	16	274576	6950286
Myrtaceae	Thryptomene	sp. Wandana (M.E. Trudgen MET 22016)		P3	36	274573	6950279
Myrtaceae	Thryptomene	sp. Wandana (M.E. Trudgen MET 22016)		P3	18	274558	6950278
Myrtaceae	Thryptomene	sp. Wandana (M.E. Trudgen MET 22016)		P3	20	274555	6950302
Myrtaceae	Thryptomene	sp. Wandana (M.E. Trudgen MET 22016)		P3	30	274587	6950310
Myrtaceae	Thryptomene	sp. Wandana (M.E. Trudgen MET 22016)		P3	13	274575	6950316
Myrtaceae	Thryptomene	sp. Wandana (M.E. Trudgen MET 22016)		P3	11	274602	6950350
Myrtaceae	Thryptomene	sp. Wandana (M.E. Trudgen MET 22016)		P3	6	274618	6950359
Myrtaceae	Thryptomene	sp. Wandana (M.E. Trudgen MET 22016)		P3	4	274617	6950370
Myrtaceae	Thryptomene	sp. Wandana (M.E. Trudgen MET 22016)		P3	13	274607	6950367
Myrtaceae	Thryptomene	sp. Wandana (M.E. Trudgen MET 22016)		P3	11	274602	6950350
Myrtaceae	Thryptomene	sp. Wandana (M.E. Trudgen MET 22016)		P3	3	274600	6950334
Myrtaceae	Thryptomene	sp. Wandana (M.E. Trudgen MET 22016)		P3	5	274589	6950336
Myrtaceae	Thryptomene	sp. Wandana (M.E. Trudgen MET 22016)		P3	7	274595	6950321
-							



Family	Genus	Species	Common Name	Status	Plant Count	Easting	Northing
Myrtaceae	Thryptomene	sp. Wandana (M.E. Trudgen MET 22016)		P3	10	274591	6950313
Myrtaceae	Thryptomene	sp. Wandana (M.E. Trudgen MET 22016)	016)		11	274583	6950302
Myrtaceae	Thryptomene	sp. Wandana (M.E. Trudgen MET 22016)		Р3	17	274575	6950292
Myrtaceae	Thryptomene	sp. Wandana (M.E. Trudgen MET 22016)		Р3	16	274576	6950286
Myrtaceae	Thryptomene	sp. Wandana (M.E. Trudgen MET 22016)		Р3	36	274573	6950279
Myrtaceae	Thryptomene	sp. Wandana (M.E. Trudgen MET 22016)		Р3	18	274558	6950278
Myrtaceae	Thryptomene	sp. Wandana (M.E. Trudgen MET 22016)		P3	20	274555	6950302
Myrtaceae	Thryptomene	sp. Wandana (M.E. Trudgen MET 22016)		P3	30	274557	6950310
Myrtaceae	Thryptomene	sp. Wandana (M.E. Trudgen MET 22016)		P3	13	274575	6950316
Myrtaceae	Thryptomene	sp. Wandana (M.E. Trudgen MET 22016)		P3	1	274558	6950325
Myrtaceae	Thryptomene	sp. Wandana (M.E. Trudgen MET 22016)		P3	8	274545	6950325
Myrtaceae	Thryptomene	sp. Wandana (M.E. Trudgen MET 22016)		P3	8	274544	6950315
Myrtaceae	Thryptomene	sp. Wandana (M.E. Trudgen MET 22016)		P3	7	274534	6950305
Myrtaceae	Thryptomene	sp. Wandana (M.E. Trudgen MET 22016)		P3	12	274533	6950290
Myrtaceae	Thryptomene	sp. Wandana (M.E. Trudgen MET 22016)		P3	5	274518	6950292
Myrtaceae	Thryptomene	sp. Wandana (M.E. Trudgen MET 22016)		P3	14	274514	6950295
Myrtaceae	Thryptomene	sp. Wandana (M.E. Trudgen MET 22016)		P3	18	274522	6950311
Myrtaceae	Thryptomene	sp. Wandana (M.E. Trudgen MET 22016)		P3	13	274529	6950324
Myrtaceae	Thryptomene	sp. Wandana (M.E. Trudgen MET 22016)		P3	5	274507	6950321
Myrtaceae	Thryptomene	sp. Wandana (M.E. Trudgen MET 22016)		P3	8	274505	6950308
Myrtaceae	Thryptomene	sp. Wandana (M.E. Trudgen MET 22016)		P3	12	274495	6950287
Myrtaceae	Thryptomene	sp. Wandana (M.E. Trudgen MET 22016)		P3	6	274489	6950280
-							



Family	Genus	Species	Common Name	Status	Plant Count	Easting	Northing
Myrtaceae	Thryptomene	sp. Wandana (M.E. Trudgen MET 22016)	MET 22016)		16	274476	6950263
Myrtaceae	Thryptomene	sp. Wandana (M.E. Trudgen MET 22016))		13	274474	6950278
Myrtaceae	Thryptomene	sp. Wandana (M.E. Trudgen MET 22016)		P3	9	274474	6950295
Myrtaceae	Thryptomene	sp. Wandana (M.E. Trudgen MET 22016)		P3	16	274485	6950325
Myrtaceae	Thryptomene	sp. Wandana (M.E. Trudgen MET 22016)		P3	3	274465	6950318
Myrtaceae	Thryptomene	sp. Wandana (M.E. Trudgen MET 22016)		P3	12	274455	6950304
Myrtaceae	Thryptomene	sp. Wandana (M.E. Trudgen MET 22016)		P3	13	274452	6950288
Myrtaceae	Thryptomene	sp. Wandana (M.E. Trudgen MET 22016)		P3	19	274442	6950271
Myrtaceae	Thryptomene	sp. Wandana (M.E. Trudgen MET 22016)		P3	8	274431	6950259
Myrtaceae	Thryptomene	sp. Wandana (M.E. Trudgen MET 22016)		P3	25	274420	6950267
Myrtaceae	Thryptomene	sp. Wandana (M.E. Trudgen MET 22016)		P3	29	274427	6950282
Myrtaceae	Thryptomene	sp. Wandana (M.E. Trudgen MET 22016)		P3	11	274427	6950292
Myrtaceae	Thryptomene	sp. Wandana (M.E. Trudgen MET 22016)		P3	20	274429	6950306
Myrtaceae	Thryptomene	sp. Wandana (M.E. Trudgen MET 22016)		P3	13	274410	6950300
Myrtaceae	Thryptomene	sp. Wandana (M.E. Trudgen MET 22016)		P3	16	274408	6950284
Myrtaceae	Thryptomene	sp. Wandana (M.E. Trudgen MET 22016)		P3	6	274393	6950291
Myrtaceae	Thryptomene	sp. Wandana (M.E. Trudgen MET 22016)		P3	5	274389	6950294
Myrtaceae	Thryptomene	sp. Wandana (M.E. Trudgen MET 22016)		P3	3	274384	6950323
Myrtaceae	Thryptomene	sp. Wandana (M.E. Trudgen MET 22016)		P3	10	274399	6950327
Myrtaceae	Thryptomene	sp. Wandana (M.E. Trudgen MET 22016)		P3	3	274429	6950447
Myrtaceae	Thryptomene	sp. Wandana (M.E. Trudgen MET 22016)		P2	1	274426	6950457
Myrtaceae	Thryptomene	sp. Wandana (M.E. Trudgen MET 22016)		P3	17	274431	6950464



Family	Genus	Species	Common Name	Status	Plant Count	Easting	Northing
Myrtaceae	Thryptomene	sp. Wandana (M.E. Trudgen MET 22016)	ET 22016)		3	274438	6950462
Myrtaceae	Thryptomene	sp. Wandana (M.E. Trudgen MET 22016)			7	274440	6950464
Myrtaceae	Thryptomene	sp. Wandana (M.E. Trudgen MET 22016)		P3	4	274444	6950459
Myrtaceae	Thryptomene	sp. Wandana (M.E. Trudgen MET 22016)		P3	2	274466	6950486
Myrtaceae	Thryptomene	sp. Wandana (M.E. Trudgen MET 22016)		P3	14	274460	6950503
Myrtaceae	Thryptomene	sp. Wandana (M.E. Trudgen MET 22016)		P3	14	274456	6950508
Myrtaceae	Thryptomene	sp. Wandana (M.E. Trudgen MET 22016)		P3	6	274468	6950508
Myrtaceae	Thryptomene	sp. Wandana (M.E. Trudgen MET 22016)		P3	10	274477	6950504
Myrtaceae	Thryptomene	sp. Wandana (M.E. Trudgen MET 22016)		P3	8	274294	6950432
Myrtaceae	Thryptomene	sp. Wandana (M.E. Trudgen MET 22016)		P3	14	274303	6950406
Myrtaceae	Thryptomene	sp. Wandana (M.E. Trudgen MET 22016)		P3	1	274298	6950397
Myrtaceae	Thryptomene	sp. Wandana (M.E. Trudgen MET 22016)		P3	10	274298	6950387
Myrtaceae	Thryptomene	sp. Wandana (M.E. Trudgen MET 22016)		P3	4	274297	6950376
Myrtaceae	Thryptomene	sp. Wandana (M.E. Trudgen MET 22016)		P3	14	274308	6950370
Myrtaceae	Thryptomene	sp. Wandana (M.E. Trudgen MET 22016)		P3	12	274301	6950356
Myrtaceae	Thryptomene	sp. Wandana (M.E. Trudgen MET 22016)		P3	7	274303	6950340
Myrtaceae	Thryptomene	sp. Wandana (M.E. Trudgen MET 22016)		P3	5	274298	6950313
Myrtaceae	Thryptomene	sp. Wandana (M.E. Trudgen MET 22016)		P3	3	274239	6950358
Myrtaceae	Thryptomene	sp. Wandana (M.E. Trudgen MET 22016)		P3	2	273912	6950235
Myrtaceae	Thryptomene	sp. Wandana (M.E. Trudgen MET 22016)		P3	3	273915	6950231
Myrtaceae	Thryptomene	sp. Wandana (M.E. Trudgen MET 22016)		P3	2	273933	6950194
Myrtaceae	Thryptomene	sp. Wandana (M.E. Trudgen MET 22016)		P3	30	273951	6950159



Family	Genus	Species	Species Common Name		Plant Count	Easting	Northing
Myrtaceae	Thryptomene	sp. Wandana (M.E. Trudgen MET 22016)	p. Wandana (M.E. Trudgen MET 22016)		8	273943	6950153
Myrtaceae	Thryptomene	sp. Wandana (M.E. Trudgen MET 22016)	p. Wandana (M.E. Trudgen MET 22016)		12	273934	6950155
Myrtaceae	Thryptomene	sp. Wandana (M.E. Trudgen MET 22016)		P3	16	273933	6950148
Myrtaceae	Thryptomene	sp. Wandana (M.E. Trudgen MET 22016)		P3	13	273929	6950133
Myrtaceae	Thryptomene	sp. Wandana (M.E. Trudgen MET 22016)		P3	15	273917	6950138
Myrtaceae	Thryptomene	sp. Wandana (M.E. Trudgen MET 22016)		P3	6	273903	6950125
Myrtaceae	Thryptomene	sp. Wandana (M.E. Trudgen MET 22016)		P3	1	273797	6950080
Myrtaceae	Thryptomene	sp. Wandana (M.E. Trudgen MET 22016)		Р3	1	274212	6950419
Myrtaceae	Thryptomene	sp. Wandana (M.E. Trudgen MET 22016)		P3	1	274215	6950426
Myrtaceae	Thryptomene	sp. Wandana (M.E. Trudgen MET 22016)		P3	10	274221	6950439
Myrtaceae	Thryptomene	sp. Wandana (M.E. Trudgen MET 22016)		P3	3	274227	6950444
Rutaceae	Philotheca	kalbarriensis		P2	1	274521	6950449
Rutaceae	Philotheca	kalbarriensis		P2	2	274668	6950380
Rutaceae	Philotheca	kalbarriensis		P2	1	274596	6950392
Rutaceae	Philotheca	kalbarriensis		P2	1	274763	6950410
Rutaceae	Philotheca	kalbarriensis		P2	1	274751	6950424
Rutaceae	Philotheca	kalbarriensis		P2	1	274750	6950393
Rutaceae	Philotheca	kalbarriensis		P2	1	274746	6950362
Rutaceae	Philotheca	kalbarriensis	 barriensis		1	274749	6950333
Rutaceae	Philotheca	kalbarriensis	s		1	274732	6950434
Rutaceae	Philotheca	kalbarriensis			1	274721	6950428
Rutaceae	Philotheca	kalbarriensis		P2	1	274705	6950347
-							



Family	Genus	Species	c	Common Name	Status	Plant Count	Easting	Northing
Rutaceae	Philotheca	kalbarriensis			P2	1	274691	6950430
Rutaceae	Philotheca	kalbarriensis			P2	1	274678	6950351
Rutaceae	Philotheca	kalbarriensis			P2	1	274663	6950355
Rutaceae	Philotheca	kalbarriensis			P2	1	274660	6950349
Rutaceae	Philotheca	kalbarriensis			P2	1	274658	6950338
Rutaceae	Philotheca	kalbarriensis			P2	1	274656	6950276
Rutaceae	Philotheca	kalbarriensis			P2	1	274642	6950254
Rutaceae	Philotheca	kalbarriensis			P2	1	274643	6950312
Rutaceae	Philotheca	kalbarriensis			P2	1	274649	6950320
Rutaceae	Philotheca	kalbarriensis			P2	1	274637	6950356
Rutaceae	Philotheca	kalbarriensis			P2	1	274628	6950295
Rutaceae	Philotheca	kalbarriensis			P2	1	274603	6950296
Rutaceae	Philotheca	kalbarriensis			P2	1	274603	6950307
Rutaceae	Philotheca	kalbarriensis			P2	1	274636	6950338
Rutaceae	Philotheca	kalbarriensis			P2	1	274618	6950359
Rutaceae	Philotheca	kalbarriensis			P2	1	274607	6950367
Rutaceae	Philotheca	kalbarriensis			P2	2	274591	6950313
Rutaceae	Philotheca	kalbarriensis			P2	2	274576	6950286
Rutaceae	Philotheca	kalbarriensis			P2	2	274575	6950316
Rutaceae	Philotheca	kalbarriensis			P2	1	274618	6950359
Rutaceae	Philotheca	kalbarriensis			P2	1	274607	6950367
Rutaceae	Philotheca	kalbarriensis			P2	2	274591	6950313
			-					



Family	Genus	Species	Common Name	Status	Plant Count	Easting	Northing
Rutaceae	Philotheca	kalbarriensis		P2	2	274576	6950286
Rutaceae	Philotheca	kalbarriensis		P2	2	274575	6950316
Rutaceae	Philotheca	kalbarriensis		P2	1	274505	6950308
Rutaceae	Philotheca	kalbarriensis		P2	1	274455	6950304
Rutaceae	Philotheca	kalbarriensis		P2	1	274410	6950300



Appendix C

Fauna



Table 7 NWCH SLK 145.6 Survey Areas Fauna Records

Туре	Family	Genus	Species	Common Name	EPBC	wc	DEC	Exotic	Record	2011	2009
Birds	Psittacidae	Melopsittacus	undulatus	Budgerigar							Х
Birds	Casuariidae	Dromaius	novaehollandiae	Emu						х	Х
Birds	Cacatuidae	Nymphicus	hollandicus	Cockatiel							Х
Birds	Campephagidae	Coracina	novaehollandiae	Black-faced Cuckoo- Shrike	Ма					х	х
Birds	Accipitridae	Aquila	audax	Wedge-tailed eagle							х
Birds	Pomatostomidae	Pomatostomus		Babbler							x
Birds	Columbidae	Ocyphaps	lophotes	Crested Pigeon							x
Birds	Cactuidae	Eolophus	roseicapilla	Galah							х
Birds	Accipitridae	Accipiter	cirrocephalus	Collared Sparrowhawk							Х
Birds	Dicruridae	Grallina	cyanoleuca	Magpie-lark						х	
Birds	Hirundinidae	Hirundo	neoxena	Welcome Swallow						х	
Birds	Dicruridae	Rhipidura	fuliginosa	Grey-Fantail						х	
Mammals	Leporidae	Oryctolagus	cuniculus	Rabbits	*					х	x
Mammals	Felidae	Felis	catus	Cat	*						х
Mammals	Bovidae	Capra	hircus	Goats	*					х	
Reptiles	Agamidae	Pogona	minor subsp. minor	Bearded Dragon							х
Reptiles	Agamidae	Ctenophorus	scutulatus	Lozenge-marked Drago	n						Х



Appendix D

Assessment Against the Ten Clearing Principles



(a) Native vegetation should not be cleared if it comprises a high level of biological diversity.

Methodology	Desktop assessment of available information and field survey results
Survey Results	Plant Species Total Vascular Plant Taxa
	GHD (2009) recorded a total of 72 flora taxa from 53 genera and 31 families in the Project Area, representing a moderate level of diversity, with two introduced species. This total is considered to be similar to that found in the local and regional area.
	Vascular Plant Taxa Diversity
	Diversity in the Project Area is considered to be comparable to that found in the local area; in similar habitats around Eurardy Station.
	Significant Plant Species
	• Three priority species were identified by GHD (2009) these were Philotheca kalbarriensis (Priority 2), Thryptomene sp. Wandana (Priority 3) and Wurmbea murchisoniana (Priority 4).
	 T. sp. Wandana occurred in the preferred habitat area as identified in by GHD (2009). The survey conducted in October 2011, indicated a total of 4450 plants and a density of 508 plants per hectare within the proposed disturbance areas of the Project Area. The highest density was recorded in the NW Area of Interest, with a density of 944.58 plants per hectare.
	• These species were recorded in the Project Area are likely to be under threat by the proposed works. However, the population recorded in the Project Area for proposed works is only 4.37% of the total recorded plants occurring within the study boundary. This is based on the total area of 200 hectares, T. sp. Wandana preferred habitat (Figure X) and based on the average population of 508.38 plants/ha, totally 101,673 plants.
	 In addition this is the most known northern extent for this species to occur, as this species has been recorded in Wandana Nature Reserve, Dartmore Road, Bulla, Mc Gauran Nature Reserve, Mount Singleton, Ninghan district, Coolcalalaya Station and the Murchison River.
	 P.kalbarriensis was recorded in low numbers in the area and surroundings. GHD considers that this species will not be impacted by the proposed works, as they occur in greater numbers outside the Project Area.
	Fauna Species
	Total Fauna Taxa
	The reconnaissance fauna survey recorded seven bird taxa and one mammal taxa from the Project Area. The survey result was considered to be a relatively good reflection of fauna species present, considered the high level of disturbance.
	Ecosystem Diversity
	Number of Ecological Communities (Plant, Fauna)
	GHD (2009) identified a total of eight vegetation types and three fauna habitats were recorded from the Project Area. This includes a cleared/degraded vegetation type.
	Habitat Diversity
	Habitats (macro- and microhabitats) found in the Project Area are also present in the local area in similar or better condition.
	Variety of Soil Types/Geological Formations
	Soil types or geological formations in the Project Area are also present in the local and regional area.
Assessment	Due to the low percentage of individual plants being impacted in the local area, the proposed works are considered unlikely to be at variance with clearing principle.



b) Native vegetation should not be cleared if it comprises the whole or a part of, or is necessary for the maintenance of, a significant habitat for fauna indigenous to Western Australia.

Methodology	Desktop assessment of available information and field survey results
Survey	Significant Fauna
Results	Threatened Fauna
	The desktop assessment indicated that threatened fauna may potentially utilise the Project Area. A potential habitat for the Western Spiny-tailed Skink was recorded within the northern extent of the Project Area. However, the desktop assessment indicated that it is not likely for the Western Spiny-tailed Skink to occur within the Project Area, because the closest known location was recorded at Bowgada and Perenjori on Wubin Mullewa Road. This habitat type is considered to be common in the local and regional area. No Threatened Fauna taxa were recorded from the Project Area. The Project Area comprised of a habitat area suitable for Malleefowl, however no nest mounds were recorded in 2009 and 2011 surveys. The Project Area also comprised of a potential habitat suitable for the Shielded Backed Trapdoor Spider, however no burrows recorded by GHD in 2009 and 2011 surveys.
	Priority Fauna
	The desktop assessment indicated the presence of priority fauna may potentially utilise the Project Area
	Other Significant Fauna
	The desktop assessment indicated that significant fauna may occur in the Project Area. Five EPBC Act Marine and/or Migratory Listed species were recorded from the Project Area. These species are considered common in Western Australia and are not under threat.
	Habitat
	Significant Habitat / Habitats of Significance
	No habitat deemed to be significant occurs in the Project Area. Habitat in the Project Area also occurs in the local area in similar or better condition. The habitat in the Project Area is disturbed by road maintenance, urban development and agricultural activities.
	Habitat Extent and Retention
	Habitats recorded in the Project Area are also found in the local area in similar or better condition. The proposed Project will not significantly diminish the extent of these habitats.
	Ecological Corridors
	The habitat in the Project Area occurs in a region with relatively disturbed ecological corridors, as a result of existing Material Pits. Therefore due to the disturbed nature, these corridors are not considered to be impacted by the proposed project.
Assessment	The Project Area does not comprise of the potential habitat for the Western Spiny-tailed Skink.
	However their potential habitat occurs in outside the proposed area of works. Therefore the
	proposed works is not considered to be at variance with this clearing principle.



(c) Native vegetation should not be cleared if it includes, or is necessary for the continued existence of, rare flora.

Methodology	Desktop assessment of available information and field survey results		
Survey	Rare Flora		
Results	Presence		
	No Threatened (Declared Rare) Flora taxa were indicated to occur within the vicinity of the Project Area as a result of database searches. No Threatened (Declared Rare) Flora taxa were recorded in the Project Area during the field survey.		
	Habitat		
	No habitat considered to be required for the continued existence of Threatened Flora is considered to be present in the Project Area.		
Assessment	Not considered to be at variance with clearing principle.		

(d) Native vegetation should not be cleared if it comprises the whole or a part of, or is necessary for the maintenance of a threatened ecological community.

Methodology	Desktop assessment of available information and field survey results		
Survey Results	 Extent and Status Vegetation Associations within the vicinity of the Project Area are considered to Vulnerable with 10% remaining. Vegetation types recorded in the Project Area are considered to be equivalent to the Vegetation Associations indicated by Beard. Communities		
	Areas No Environmentally Sensitive Areas occur within or immediately adjacent to the Project Area.		
Assessment	Not considered to be at variance within clearing principle.		



(e) Native vegetation should not be cleared if it is significant as a remnant of native vegetation in an area that has been extensively cleared.

Methodology	Desktop assessment of available information and field survey results		
Survey Results	Vegetation • Extent and Status		
	Vegetation Associations within the vicinity of the Project Area is considered Least Concern, with 81.1% (11,128.9 ha) of the pre-European extent considered to be remaining in the Geraldton Sandplains. Vegetation types recorded in the Project Area are considered to be equivalent to the Vegetation Associations indicated by Beard.		
	 Regionally Significant Areas Vegetation within the Project Area is not considered to contain communities required to maintain ecosystem services (e.g. hydrological processes). 		
Assessment	Not considered to be at variance with clearing principle.		

(f) Native vegetation should not be cleared if it is growing in, or in association with, an environment associated with a watercourse or wetland.

Methodology	Desktop assessment of available information and field survey results		
Survey Results Watercourses and Wetlands			
	Vegetation		
	There are no water courses or wetlands within the Project Area.		
	No groundwater dependent ecosystems occur within or adjacent to the Project Area.		
Assessment	Not considered to be at variance with clearing principle.		



(g) Native vegetation should not be cleared if the clearing of the vegetation is likely to cause appreciable land degradation.

Methodology	Desktop assessment of available information and field survey results
Survey	Land Degradation
Results	Soil Erosion
	The Project proposes to clear vegetation to allow for the material pit investigation.
	Short-term soil erosion may occur at the Project site due to excavation requirements.
	However, any long-term soil erosion can be mitigated by use of appropriate design and site
	management measures.
	Soil Acidity
	The clearing of vegetation is not considered negligible, as there is an extremely low
	probability for ASS to occur within the Project Area.
Assessment	Not considered to be at variance with clearing principle.

(h) Native vegetation should not be cleared if the clearing of the vegetation is likely to have an impact on the environmental values of any adjacent or nearby conservation area.

Methodology	Desktop assessment of available information and field survey results
Survey	Conservation Areas
Results	Protected Areas
	Kalbarri National Park and Toolonga Nature Reserve are located approximately 5 km to the south-west and 50 km to the north-east of the Project Area respectively. These conservation areas are a significant distance from the Project Area. Clearing of vegetation within the Project Area is not likely to have an impact on the environmental values of these conservation areas.
	Ecological Linkages
	The Project Area occurs in a region where the vegetation where ecological linkages remain mostly intact. Existing ecological linkages are not considered to be impacted by the proposed works.
Assessment	Not considered to be at variance with clearing principle.



(i) Native vegetation should not be cleared if the clearing of the vegetation is likely to cause deterioration in the quality of surface or underground water.

Methodology	Desktop assessment of available information and field survey results		
Survey	Water Quality		
Results	Catchment Areas		
	No proclaimed Public Drinking Water Supply Catchment occurs within the Project Area.		
	Groundwater		
	The clearing of vegetation is not considered to cause an alteration to the quality of groundwater in or adjacent to the Project Area.		
	No groundwater dependent ecosystems occur in or adjacent to the Project Area.		
	Surface Water		
	No surface water occurs in or adjacent to the Project Area.		
Assessment	Not considered to be at variance with clearing principle.		

(j) Native vegetation should not be cleared if clearing the vegetation is likely to cause, or exacerbate, the incidence or intensity of flooding.

Methodology	Desktop assessment of available information and field survey results		
Survey	Water Quantity		
Results	Flooding		
	The clearing of vegetation in the Project Area is not considered to alter the frequency or intensity of flood events. Runoff coefficients in the Project Area are not likely to be		
Assessment	significantly altered by the clearing of native vegetation. Not considered to be at variance with clearing principle.		



GHD

Level 1, 209 Foreshore Drive Geraldton WA 6530 PO BOX 164 Geraldton WA 6531 T: (08) 9920 9400 F: (08) 9920 9499 E: getmail@ghd.com.au

© GHD 2011

This document is and shall remain the property of GHD. The document may only be used for the purpose for which it was commissioned and in accordance with the Terms of Engagement for the commission. Unauthorised use of this document in any form whatsoever is prohibited.

Document Status

Rev No. Author	Reviewer		Approved for Issue		
	Name	Signature /	Name	Signature	Date
S. Petts	J. Foster		J. Foster		13/03/12
		41			
		Author Name	Author Name Signature	Author Name Signature Name	Author Name Signature Name Signature